North Corridor Update



Snohomish County Council March 22, 2023

Largest rail expansion in the country

Serving a region of over 3 million

Link Light Rail

- 116-mile regional system with over 50 stations at build-out
- Connecting Everett, Lynnwood Bellevue, Redmond, Kirkland, Issaquah, Tacoma, Ballard and West Seattle





Lynnwood Link Extension



Lynnwood Link Extension

Length: 8.5 miles

Stations: 4 stations

Start of Service: 2024

Daily Project Riders: 47,000 - 55,000 daily riders (2026)

Projected travel times:

Lynnwood to Westlake (downtown Seattle): 28 minutes

Shoreline South/148th to University of Washington: 11 minutes

Lynnwood to Bellevue Downtown: 51 minutes

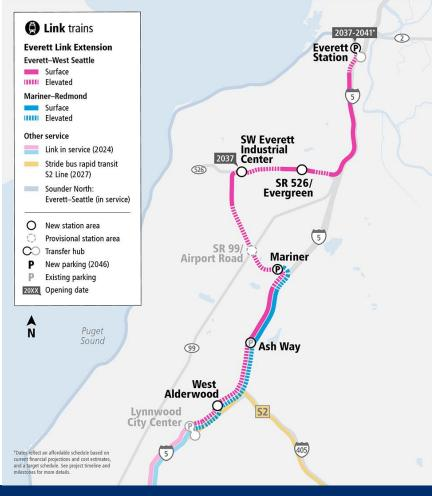


Everett Link Extension

Everett Link Extension

ST3 Representative Project

- Length: 16 miles
- **Stations:** six plus one provisional (unfunded) station
- **Opening service:** 2037 2041
- New parking at Everett Station and Mariner station opens 2046





Operations and Maintenance Facility North

Facility supports system-wide needs

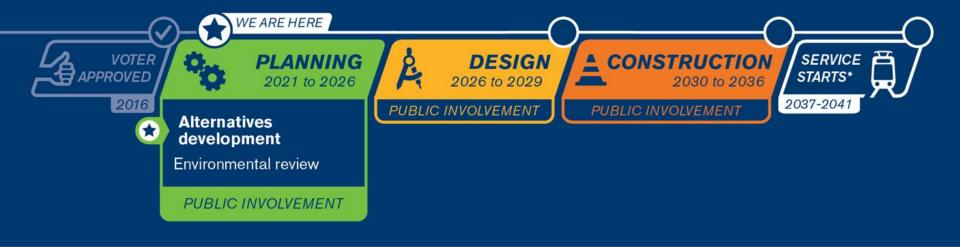
- Critical facility to store, maintain and repair the trains
- Capacity: 150+ light rail vehicles
- Supports 450+ high-skilled, living wage jobs at the facility
- Opens 2034



Example: OMF East (Bellevue)



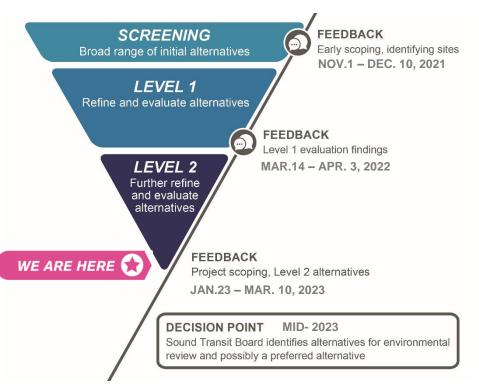
Everett Link Schedule



*Dates reflect an affordable schedule based on current financial projections and cost estimates, and a target schedule. Schedule is subject to change.



Alternatives development process

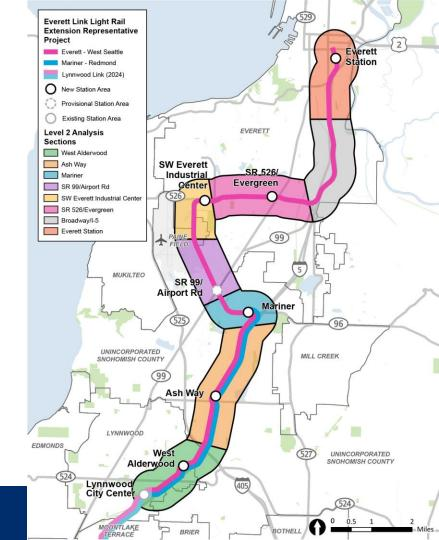




Station & Route Alternatives Review

Project Sections

- Project divided into 8 sections for evaluation
- Generally, each section includes all station alternatives for one station area and associated route alternatives



Everett Station

Everett Station

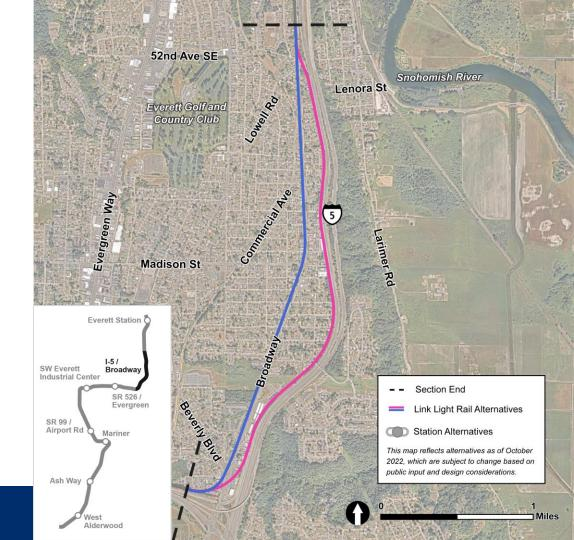
- All stations and routes are elevated.
- Northern end of the Link system and a major connection hub.
- Approximately 1,000 new parking spaces planned by 2046.



I-5 / Broadway Routes

I-5 / Broadway Routes

- Section includes two route alternatives from SR 526 and I-5 to Lowell Road and I-5.
- Section does not include a station.



SR 526 / Evergreen

SR 526/Evergreen

Key Features

- All stations and routes are elevated except EGN-A, which would be just below street level.
- Bus stops would be located on existing streets.
- No new parking is included at this station as part of this project.



19 DRAFT subject-to-change

SW Everett Industrial Center

SW Everett Industrial Center

- All stations and routes are elevated.
- All options are within the Paine Field/Boeing Everett Manufacturing/Industrial Center.
- Bus stops may remain on-street and off-street on the station area
- Includes space for shuttle service to Paine Field Airport and to the Boeing Everett Production Facility.
- No new parking is included in this station area.



SR 99 / Airport Road

SR 99/Airport Rd

- All stations and routes would be elevated.
- This station is provisional, meaning it is part of the planning process but not yet funded for construction.
- Bus stops would be located on existing streets.
- No new parking is included in this station area.





Mariner

- All stations and routes are elevated.
- Community Transit serves this area with local buses and the Swift Green Line.
- Major hub for local and regional buses and a light rail transfer point.
- Approximately 550 new parking spaces are planned at this station by 2046.
- Snohomish County is actively seeking funding for a new multimodal crossing along 130th Street across I-5 to 8th Avenue W.





Ash Way

- ASH-A station would be elevated, and ASH-D station would be just below street level.
- Community Transit serves this area with local and commuter buses, including future Swift Orange Line.
- Snohomish County plans to complete a new multimodal crossing of I-5 north of 164th Street SW, which is partially funded.
- No new parking is included in this station area.



West Alderwood

West Alderwood

- All routes and stations are elevated.
- Bus stops may be located both on existing streets and in future offstreet areas.
- No new parking is included in this station area.

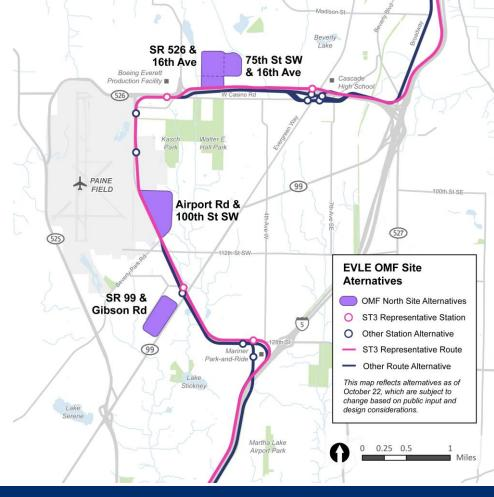


OMF North

OMF North

- Supports the entire system.
- Approximately 60-70+ acres required.
- Support more than 450 high-skilled, living wage jobs.
- Average employee wage is more than \$40 per hour at existing OMF facility.







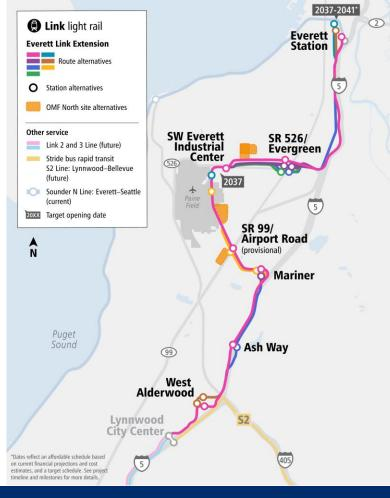
Scoping, Public Engagement and Next Steps

Scoping Jan.23-Mar.10

Public meeting dates:

- Virtual: February 7, 2023 (5:30-7:30 pm)
- In-Person: February 15, 2023 (5:30-7:30pm) Cascade High School
- Virtual: March 1, 2023 (11:30 am-1:30 pm)

Scoping is an opportunity for agencies, Tribes, and members of the public to submit formal comments



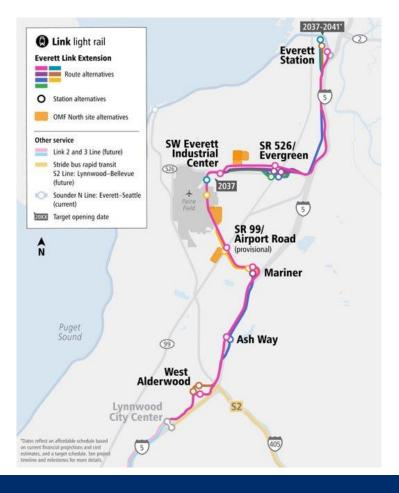


EVLE Decision Making Process

Scoping	Jan 23 – Mar 10	Level 2 Evaluation Results & public input on alternatives and topics for the Draft EIS
CAG Meeting #7	March 29	Level 2 Evaluation Results & recommendation to ELG
ELG Meeting #8	April 25	Level 2 Evaluation Results & recommendation to Board
Sound Transit Board System Expansion Committee	May 11	Briefing on Scoping input and CAG/ELG update
Sound Transit Board System Expansion Committee	June 8	Identify preferred alternative and other alternatives for environmental review
Sound Transit Board	June 22	Identify alternatives for environmental review with a Preferred Alternative



Questions?









soundtransit.org
f < 0</p>