#### SNOHOMISH COUNTY COUNCIL Snohomish County, Washington

#### **MOTION NO. 23-006**

#### AUTHORIZING THE PROSECUTING ATTORNEY TO COMMENCE CONDEMNATION PROCEEDINGS LARCH WAY/LOGAN RD & LOCUST WAY INTERSECTION IMPROVEMENTS RC 1591 / UPI #16-0037 PARCEL 006

WHEREAS, it is a necessary and proper governmental purpose for Snohomish County to make certain road improvements to an existing County road, namely, Larch Way/Logan Rd & Locust Way Intersection Improvements; and

WHEREAS, the County Council previously approved the right-of-way plan and funding plan for Larch Way/Logan Rd & Locust Way Intersection Improvements; and

WHEREAS, the legal description of the parcel of real property to be acquired and a description of all persons having an interest of record so far as is known to the Council or appearing of record, are shown on Exhibits "A" through "H" attached hereto and made a part hereof: and

WHEREAS, the property to be acquired is in accordance with the Council approved Right-of-Way Plan dated, 2/04/2020 on file with the Snohomish County Department of Public Works and consistent with the project prospectus as approved by the Washington State Department of Transportation; and

WHEREAS, the owners and/or all persons having an interest in said real properties are unable to agree upon compensation to be paid by Snohomish County for such properties;

NOW, THEREFORE, ON MOTION:

The County Council finds and determines that the acquisition of the real property described in Exhibits "D" through "H" are necessary for County purposes for certain road improvements to Larch Way/Logan Rd & Locust Way Intersection Improvements and the Prosecuting Attorney of Snohomish County is hereby authorized and directed to commence condemnation proceedings and make all litigation decisions, including settlement, for said real properties.

PASSED this 1<sup>st</sup> day of February, 2023.

SNOHOMISH COUNTY COUNCIL Snohomish County, Washington

J*ared Mead* Incil Chair

ATTEST:

### EXHIBIT "A" Parties of Interest

**Legal Representative:** John Paul Turner, Rodgers Deutsch & Turner Address: Three Lake Bellevue Drive, Suite 100, Bellevue, WA 98005

**Vestee:** Phillip D. Wiggins and Tarha C. Wiggins, husband and wife Mailing Address: 1515 Logan Road, Lynnwood, WA 98036-8640 Site Address: 1515 Logan Road, Lynnwood, WA 98036-8640

Beneficiary: School Employees Credit Union of Washington

**Beneficiary:** Mortgage Electronic Registration System, Inc., acting solely as nominee for NFM, Inc. dba NFM Lending

EXHIBIT "B" Vicinity Map

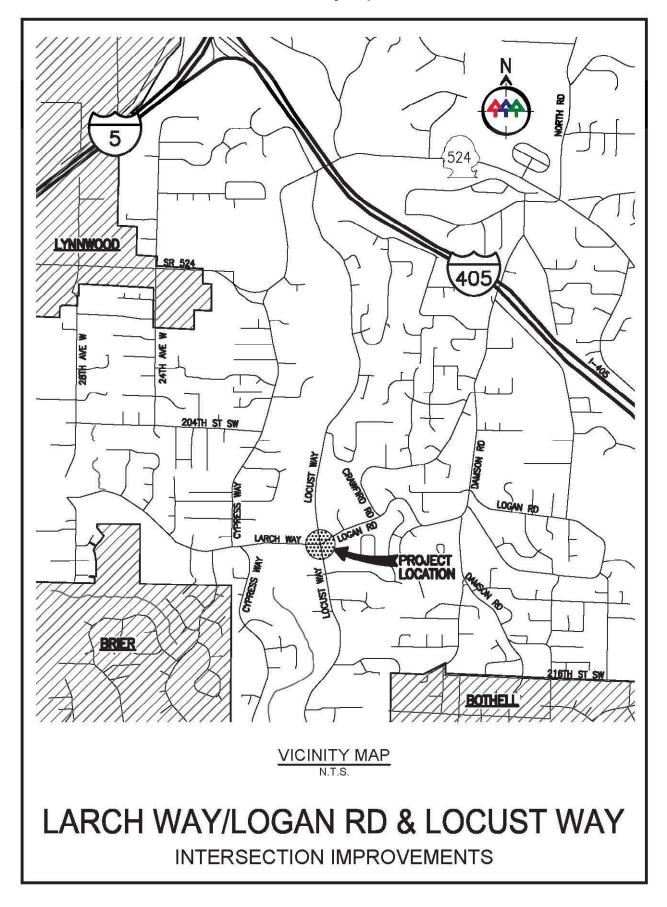
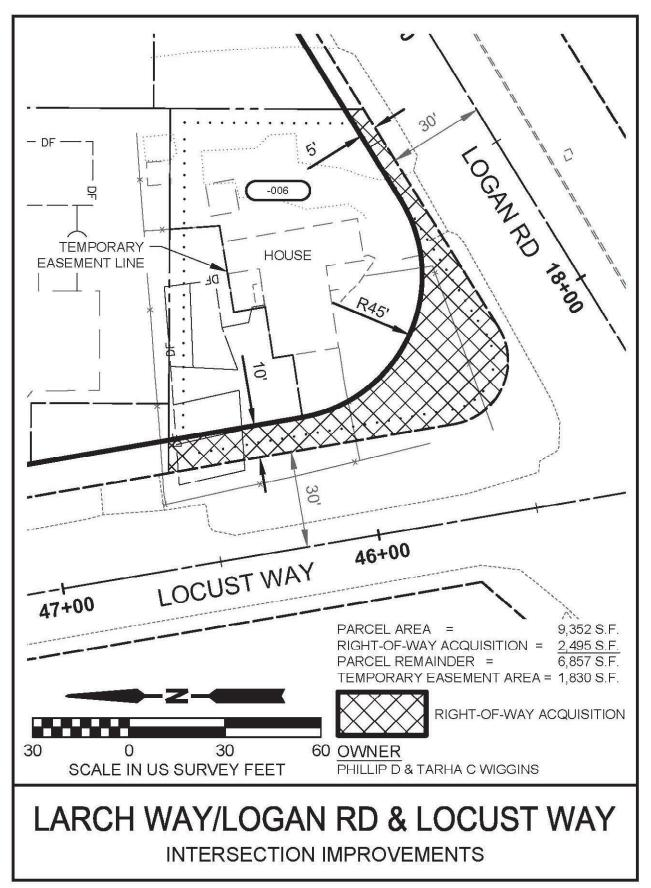


EXHIBIT "C" Site Plan



### EXHIBIT "D" Legal Description for Fee Acquisition

Larch Way/Logan Rd & Locust Way Intersection Improvements Survey 4658, RC 1591, UPI 16-0037 (Wiggins) -006 May 11, 2022

### **EXHIBIT 'A'**

### Right-of-way (see Exhibit 'B'):

All that real property in the southeast quarter of section 23, township 27 north, range 4 east, Willamette Meridian, in the County of Snohomish, State of Washington, being a portion of that parcel conveyed by deed at Auditor's File No. 200908060423, records of said county, described as follows:

That portion of said parcel lying southeasterly, southwesterly, and westerly of the following described line:

**BEGINNING** at a point on the easterly line of said parcel, said point lying 35.00 feet northwesterly, measured at right angles, of the monumented right-of-way alignment of Logan Road.

Thence parallel with said right-of-way alignment southwesterly to the beginning of a tangent curve to the right.

Thence along said curve to the right, having a radius of 45.00 feet, to the point of tangency with a line parallel with, and 40.00 feet easterly, of the monumented right-of-way alignment of Locust Way.

Thence parallel with said right-of-way alignment, northerly to the northerly line of said parcel and the **TERMINUS** of the herein described line.

Containing an area of 2,495 square feet, more or less.

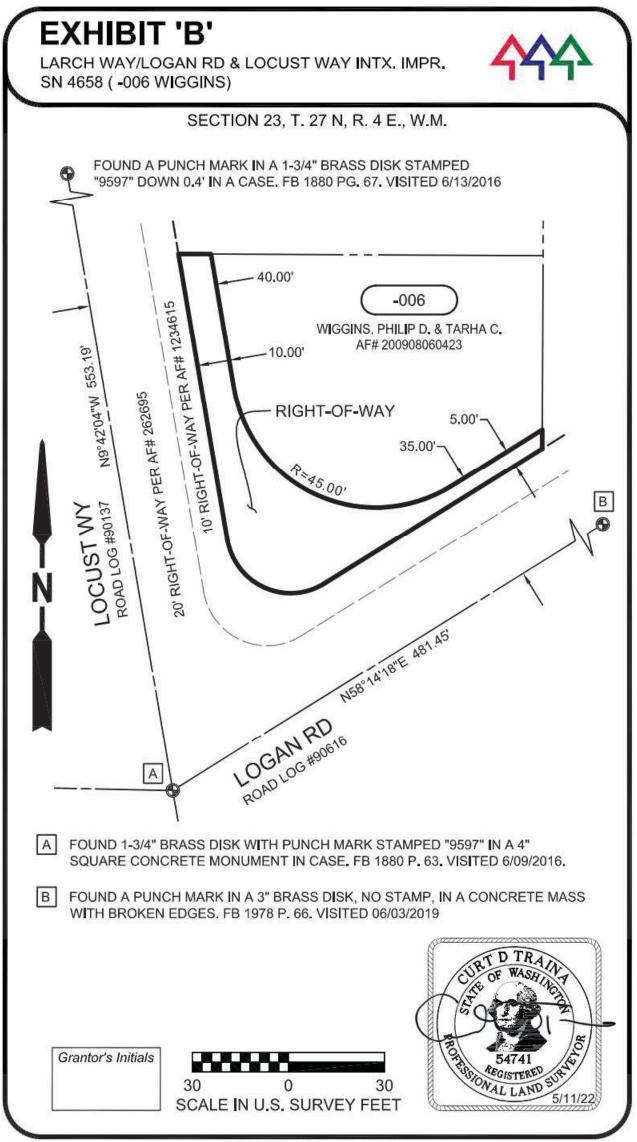
Grantor's Initials	iels		



\\snoco\sdrives\SPW\_Data\PW\_Project\_Data\_Management\6-PROJECTS\\_Old Projects\4500-4999\4658\OFFICE DATA\DESCRIPTIONS\006-RW.doc

Page of page(s)

### EXHIBIT "E" Parcel Map for Fee Acquisition



PAGE OF PAGE(S)

### EXHIBIT "F" Legal Description for Temporary Easement

Larch Way/Logan Rd & Locust Way Intersection Improvements Survey 4658, RC 1591, UPI 16-0037 (Wiggins, Philip & Tarha) -006 July 5, 2022

# EXHIBIT 'A'

### Temporary Construction Easement (see Exhibit 'B'):

All that real property in the southeast quarter of section 23, township 27 north, range 4 east, Willamette Meridian, in the County of Snohomish, State of Washington, being a portion of that parcel conveyed by deed at Auditor's File No. 200908060423, records of said county, described as follows:

That portion of said parcel lying northerly of the following described line:

**COMMENCING** at a point on the monumented right-of-way alignment of Locust Way lying 120.77 feet northerly from a 1-3/4" brass disk with punch mark stamped "9597" in a 4-inch square concrete monument in case marking the intersection of Locust Way with Logan Road and Larch Way.

Thence from said **POINT OF COMMENCEMENT** perpendicular to said right-of-way alignment easterly a distance of 40.00 feet to the **BEGINNING** of the herein described line.

Thence the following 6 courses:

- 1) North 81°12'43" East a distance of 19.83 feet.
- 2) North 8°47'17" West a distance of 6.19 feet.
- 3) North 81°11'18" East a distance of 16.11 feet.
- 4) North 9°39'40" West a distance of 9.91 feet.
- 5) North 80°33'04" East a distance of 27.37 feet.
- 6) North 4°00'44" West a distance of 15.59 feet, more or less, to the northerly line of said parcel and the **TERMINUS** of the herein described line.

EXCEPT that right-of-way to be conveyed to Snohomish County by separate instrument.

Containing an area of 1,830 square feet, more or less.

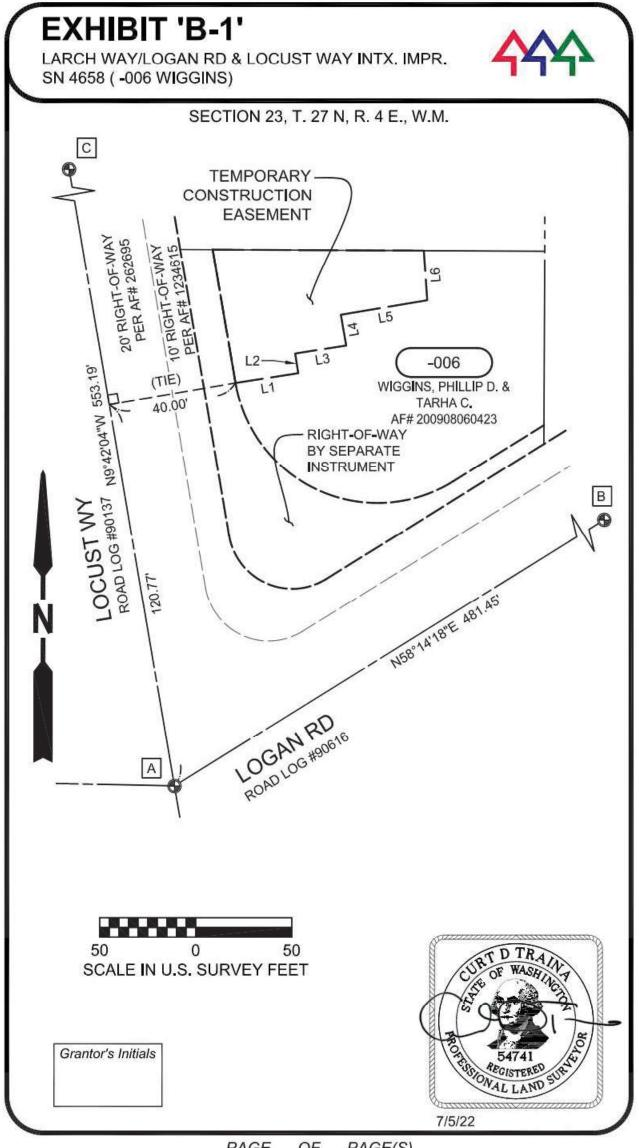
Grentor's Initials



\\snoco\sdrives\SPW\_Data\PW\_Project\_Data\_Management\6-PROJECTS\\_Old Projects\4500-4999\4658\OFFICE DATA\DESCRIPTIONS\006-TCE.doc

Page of page(s)

# **EXHIBIT "G" Parcel Map for Temporary Easement**



PAGE OF PAGE(S)

# EXHIBIT "H" Parcel Map for Temporary Easement

EXHIBIT 'B LARCH WAY/LOGAN SN 4658 ( -006 WIGGI	RD & L	OCUST WAY	Y INTX. IN	/IPR.	4	Ϋ́			
<ul> <li>SECTION 23, T. 27 N, R. 4 E., W.M.</li> <li>FOUND 1-3/4" BRASS DISK WITH PUNCH MARK STAMPED "9597" IN A 4" SQUARE CONCRETE MONUMENT IN CASE. FB 1880 P. 63. VISITED 6/09/2016.</li> <li>FOUND A PUNCH MARK IN A 3" BRASS DISK, NO STAMP, IN A CONCRETE MASS WITH BROKEN EDGES. FB 1978 P. 66. VISITED 06/03/2019.</li> <li>FOUND A PUNCH MARK IN A 1-3/4" BRASS DISK STAMPED "9597" DOWN 0.4' IN A CASE. FB 1880 PG. 67. VISITED 6/13/2016.</li> </ul>									
		LINE TAB	LE	6					
	NO.	BEARING	DIST.						
	L1	N81°12'43"E	19,83'						
	L2	N8°47'17"W	6.19'						
	L3	N81°11'18"E	16.11'						
	L4	N9°39'40"W	9.91'						
	L5	N80°33'04"E	27.37'						
	L6	N4°00'44"W	15.59' <del>±</del>	9					
Grantor's Initials				( The second	BT D TR. OF WASE 54741 AEGISTERE				