| | | | | | |
|------|-----|--------------|-------|--------------------------------------|----------|
| HOM | ινы | $rrac{1}{2}$ | INIIV | IIIIIIIIIIIIIIIIIIIIIIIIIIIIIIIIIIII | NI (111 |
| | | | | | |

| EXHIBIT # | 3.1.1 | |
|-----------|-------|--|
| | | |

Executive/Council Action Form (ECAF)

ITEM TITLE:

MOTION NO. 21-147, approving the Final List of Amendments to the GMA Comprehensive Plan (GMACP) and GMA Development Regulations for Docket XXI

DEPARTMENT: Planning & Development Services

ORIGINATOR: Steve Skorney

EXECUTIVE RECOMMENDATION: Approve

PURPOSE: The County Council shall review the PDS recommendations on proposed amendments to the Snohomish County GMACP and development regulations to determine in a public hearing which of the proposed amendments should be further processed on Final Docket XXI for final action by the County Council in 2024.

BACKGROUND:

- PDS conducted initial evaluations of 24 non-county initiated (docket) applications to amend the comprehensive plan and implementing development regulations submitted by the October 30, 2020, deadline.
- The 24 Docket XXI applications are being considered in a major docket amendment cycle in conjunction with the 2024 GMACP Update. Twenty of these applications propose amending urban growth area boundaries.
- PDS evaluated the docket proposals for consistency with each of the applicable initial docket review criteria in SCC 30.74.030 and 30.74.040 including whether the proposed amendments are consistent with the CPPs, the MPPs, and the GMA. PDS can only recommend further processing if a proposal meets all of the applicable docket criteria.
- The County Council is required to review the PDS recommendations and has the legislative discretion in a public hearing to determine which of the docket proposals should be further processed on the final docket.
- The County Council has the discretion to modify a proposal or provide an alternative proposal to address reasons provided by PDS to recommend not further processing a proposal.

FISCAL IMPLICATIONS:

| EXPEND : FUND, AGY, ORG, ACTY, OBJ, AU | CURRENT YR | 2ND YR | 1ST 6 YRS |
|---|------------|--------|-----------|
| | | | |
| | | | |
| | | | |
| | | | |
| TOTAL | | | |

| REVENUE: FUND, AGY, ORG, REV, SOURCE | CURRENT YR | 2ND YR | 1ST 6 YRS |
|--------------------------------------|------------|--------|-----------|
| | | | |
| | | | |
| | | | |
| | | | |
| TOTAL | | | |

DEPARTMENT FISCAL IMPACT NOTES:

No fiscal impacts anticipated and no budget action needed as this motion only determines if a proposal shall be further processed by PDS.

| CONTRACT INFOR | RMATION: | | |
|--|------------|--------|--|
| ORIGINAL | CONTRACT# | AMOUNT | |
| AMENDMENT | CONTRACT# | AMOUNT | |
| Contract Period ORIGINAL AMENDMENT | STARTSTART | ENDEND | |

 $\textbf{OTHER DEPARTMENTAL REVIEW/COMMENTS:} \ \ \textbf{Approved/Reviewed by Finance and Risk}$

| CNICHI | α | | |
|--------|----------|--------|--|
| | INVIISH | COUNTY | |
| | | | |

| EXHIBIT # | 3.1.2 |
|-----------|----------|
| FILE MO | T 21-147 |

SNOHOMISH COUNTY COUNCIL Snohomish County, Washington

MOTION NO. 21-147

A MOTION OF THE SNOHOMISH COUNTY COUNCIL APPROVING THE FINAL LIS OF AMENDMENTS TO THE GMA COMPREHENSIVE PLAN (GMACP) AND CMA DEVELOPMENT REGULATIONS FOR DOCKET XXI

WHEREAS, the Snohomish County Council (county council) adopted chaote 30.74 SCC, "Growth Management Act Public Participation Program Docketing," to comply with the requirements of RCW 36.70A.130 and .470 in order for interested persons to propose amendments and revisions to the comprehensive plan or development regulations; and

WHEREAS, the county council has determined that the consideration of such proposed amendments to the GMCP or development regulations would promote a county purpose as established under RCW 36.70A.130 and 36.70A.470 and chante 30 M SCC; and

WHEREAS, the Department of Planning and Development Services (PDS) has processed twenty-four non-county initiated docket proposals received by the October 30, 2020, deadline as major docket cycle amendments and has evaluated the proposed amendments for consistency with the initial docket review criteria in SCI 30.74.030(1) and 30.74.040;

NOW, THEREFORE ON MOTION, the county council hereby approves proposals from the attached list for inclusion on Final Dacket XXI and authorizes the county executive, through PDS, to process the proposed amendments consistent with chapters 30.73 and 30.74 SCC, including environmental review under the State Environmental Policy Act (SEPA), for final docket consideration in 2024 in casiumation with final action on the 2024 GMA comprehensive plan update.

| PASSED this day of | , 2021 |
|----------------------------|--|
| Yole | SNOHOMISH COUNTY COUNCIL Snohomish County, Washington |
| ATTEST: | Council Chair |
| Asst. Clerk of the Council | |

| ID# | Applicant | Proposed Amendments | Place on Final Docket | Do Not Process Further |
|-------|--------------------------|--|-----------------------------|------------------------------|
| | General Policy Plan Amen | dments and Implementing Re | ezones | |
| DR1 | Town of Darrington | Darrington Urban Growth Area (UGA) adjustment, Future Land Use (FLU) redesignations & rezones | | |
| LS1 | City of Lake Stevens | Lake Stevens UGA expansion, FLU redesignation & rezone | 2/2 | |
| LS2 | City of Lake Stevens | Lake Stevens UGA expansion, FLU redesignation & recone | | |
| LS3 | City of Lake Stevens | Lake Steven UCA expansion, FAU redesignation & rezone | | |
| LS4 | City of Lake Stevens | Ak Stevens UGA xransion, FLU redesignations & rezones | | |
| LS5 | Glenn Gustafson | Lake Stevens UGA expansion, FLU redesignations & rezones | | |
| LS6 | Taylor McLaren | Lake Stevens UGA expansion, FLU redesignations & rezones | | |
| MALT1 | on to gement | Maltby UGA expansion, FLU redesignation & rezone | | |
| MV1 | Natural 9 Holdings | Marysville UGA expansion, FLU redesignation, rezone & policy/objective | | |
| MV2 | Northpoint Development | Marysville UGA expansion, FLU redesignation, rezone & policy/objective | | |
| MON1 | Wade Edelbrock | Monroe UGA expansion, FLU redesignation & rezone | | |

| ID# | Applicant | Proposed Amendments | Place on Final Docket | Do Not Process Further |
|--------|----------------------------|--|-----------------------------|------------------------------|
| MON2 | Davis-Johnson | Monroe UGA expansion, FLU redesignation & rezone | | 5 |
| STAN1 | City of Stanwood | Stanwood UGA expansion | | |
| SW8 | Charles Austin | SW UGA expansion, FLU redesignation & rezone | 0 | |
| SW9 | Norm Crooks | SW UGA expansion, FLU redesignations & rezores | S | |
| SW10 | CS Real Estate Development | FLU redesignation & rezon | | |
| SW11 | Todd McNeal | FLU redesignation & reliane | | |
| SW13 | Gerald Morrier | SW UGA expansion, FLU redesignation & rezone | | |
| SW14 | Janice Petrie | SW(UCA) expansion, FLU rode signation & rezone | | |
| SW15 | RNK Investments | UGA expansion, FLU redesignation & rezone | | |
| SW16 | Village Life | SW UGA expansion, FLU redesignation & rezone | | |
| SW17 | Town of V ood vay | SW UGA expansion, FLU & MUGA redesignation & rezone, | | |
| RURAL1 | Va. Dam Farms | FLU redesignation & rezone | | |
| | Snohomish Coun | ty Code (SCC) Amendment | | |
| SW12 | Mike Mietzner | Title 30 Code Amendment | | |

| EXHIBIT # | 3.1.3 | |
|-----------|-------|--|
| | | |

FILE MOT 21-147

Snohomish County Capital Facility Development Cost Analysis Summary

Project/Document Title: MOTION NO. 21-147 A MOTION OF THE SNOHOMISH COUNTY COUNCIL APPROVING THE FINAL LIST OF AMENDMENTS TO THE GMA COMPREHENSIVE PLAN (GMACP) AND GMA DEVELOPMENT REGULATIONS FOR DOCKET XXI

Date: March 25, 2021

Primary Staff Contact: Steve Skorney, PDS, ext. 2207

General Cost Analysis Summary:

Snohomish County PDS conducted an initial review and evaluation of twenty-four non-county-initiated docket proposals to amend the GMACP and implementing development regulations. The County Council is required to review the PDS evaluation for each docket proposal and, at a public hearing, determine which of the proposals should be further processed as part of Final Docket XXI.

The docket proposals are being considered as major docket cycle amendments to the comprehensive plan as twenty of the twenty-four proposals will alter urban growth area boundaries. This capital facilities development cost analysis summary is a non-project programmatic review. A more detailed review of county-funded impacts to county capital facilities would occur if there is a future site-specific land use or building permit application that is an outcome of these proposals.

| Necessary Facility | Quantification/Qualification of Anticipated Cost: | | | | |
|-----------------------|---|--|--|--|--|
| Parks | County Funded Impacts – Potential increase in collected park impact fees due to potentially higher population and employment densities in certain existing urban areas and in new urban areas that were previously rural. Potential increase in county expenditures to maintain level of service commitments. | | | | |
| | Other Fund Sources Impacts – None | | | | |
| Roads & | County Funded Impacts – Potential increases in costs to develop, improve and maintain | | | | |
| Transit | roads. Potential increase in collected transportation impact fees due to potentially higher | | | | |
| | population and employment densities in certain existing urban areas and in new urban | | | | |
| | areas that were previously rural. | | | | |
| | Other Fund Sources Impacts – None anticipated | | | | |
| Surface | County Funded Impacts – Potential increases in costs to build and maintain drainage | | | | |
| Water | facilities to mitigate impacts. Potential increases in collected drainage fees due to | | | | |
| | potentially greater impervious surfaces. | | | | |
| | Other Fund Sources Impacts – None anticipated | | | | |
| Public | County Funded Impacts – None, funding of schools is responsibility of local districts. | | | | |
| Schools | Other Fund Sources Impacts – None | | | | |
| Electric | County Funded Impacts – None, funding of electric power is responsibility of local districts | | | | |
| Power | or cities. | | | | |
| | Other Fund Sources Impacts – None | | | | |
| Public | County Funded Impacts – None, funding of public water is responsibility of local districts or | | | | |
| Water | cities. | | | | |
| | Other Fund Sources Impacts – None | | | | |
| Wastewater | County Funded Impacts – None, funding of wastewater is responsibility of local districts or | | | | |
| | cities. | | | | |
| | Other Fund Sources Impacts – None | | | | |

ECAF NO.: ECAF RECEIVED:

MOTION ASSIGNMENT SLIP

SNOHOMISH COUNTY COUNCIL

EXHIBIT # _______

FILE MOT 21-147

| TO: Clerk of the Cou | ncil | |
|----------------------|--|--|
| TITLE OF PROPOSED | MOTION: | |
| ~~~~~~~~~ | ~~~~~~~~~~~~~~~~~~~~~~~~~~~~~~~~~~~~~~~ | ~~~~~~~ |
| Clerk's Action: | Proposed Motion | No |
| Assigned to: | | Date: |
| | OMMITTEE RECOMME | |
| On | , the Committee made the fol | lowing recommendation: |
| | cil for action on: | |
| | and date for a public hearing. suggestial as amended for action on: | sted time and date is 01/19/22 @ 10:30 a.m |
| Move to Counc | cil with no recommendation | |
| | should not be placed on the Cosed for routine items that do not requive Legislative Session) | |
| | should not be placed on the Adenda may be used for routine action to | |
| | N Nel | |

Committee Chair

EXHIBIT # 3.1.5

FILE MOT 21-147

| Docket Applicant | UGA Boundary Change | Urban Infill | Other | Location | Recommend on Final Docket |
|-------------------------------|--|--------------|-------|--|------------------------------|
| Darrington UGA | | | | | |
| (DR1) Town of Darrington | Remove 262 acres (ULDR3/UI/PIU) from NW portion of UGA; Add 265 ac. (ULDR3/UI/PIU) to the NE boundary; and Add 19 ac. (ULDR3) to the SE boundary | N/A | N/A | Removal area is in the west portion of the UGA and north of SR530; addition areas are north of the town along both sides of SR 530 and south of the town, west of Mt. Loop Hwy | No |
| Lake Stevens UGA | | | | | |
| (LS1) City of Lake Stevens #1 | Add 296 acres (UI) to the north UGA boundary | N/A | N/A | North of SR92 and city limits, east of SR9 and south of 44 th St. NE | No |
| (LS2) City of Lake Stevens #2 | Add 3.42 acres (UI) to the east UGA boundary | N/A | N/A | Southeast corner of 28 th St. NE and Machias Rd. | No |
| (LS3) City of Lake Stevens #3 | Add 516 acres (ULDR) to the west UGA boundary | N/A | N/A | West of city limits, east of Sunnyside Blvd., south of Soper Hill Rd., north of SR204 | No |
| (LS4) City of Lake Stevens #4 | Add 683 acres (ULDR/UCOM) to the south UGA boundary | N/A | N/A | South of city limits, west of 103 rd Ave. SE, north of 36 th St, SE, east of US2 | No |
| (LS5) Glenn Gustafson | Add 81 acres (UI/UMDR/PIU) to the east UGA boundary | N/A | N/A | East of Machias Rd., south of 20 th St. NE | No |
| (LS6) Taylor McLaren | Add 287 acres (UMDR/UCOM) to the northeast UGA boundary | N/A | N/A | North of city limits and northwest of the intersection of SR92 and Machias Rd. and east of 118 th and 123 rd Aves. | No |

| Docket Applicant | UGA Boundary Change | Urban Infill | Other | Location | Recommend on Final Docket |
|---------------------------------|---|--------------|---|---|------------------------------|
| Maltby UGA | | | | | |
| (MALT1) John Vangemert | Add 11.75 acres (UI) to the southeast UGA boundary | N/A | N/A | South of 240 th St. SW, east of Snohomish- Woodinville Rd and adjacent to the King County line | No |
| Marysville UGA | | | | | |
| (MV1) Natural 9 Holdings | Add 141 acres (UMDR)to the east UGA boundary | N/A | Delete GPP Objective LU6.D and Policy LU6.D.1 | East of city limits, south of 132 nd St. NE and west of 67 th Ave. NE | No |
| (MV2) Northpoint Development | Add 182.5 acres (UI) to the east UGA boundary | N/A | Delete GPP Objective LU6.D and Policy LU6.D.1 | North and east of city limits, north of 152 nd St. NE and west of 67 th Ave. NE | No |
| Monroe UGA | | | | | |
| (MON1) Wade Edelbrock | Add 87 acres (ULDR) to the north UGA boundary | N/A | N/A | North of city limits and northeast of Chain Lake Road | No |
| (MON2) Davis-Johnson | Add 22 acres (ULDR) to the north UGA boundary | N/A | N/A | North of city limits and west of Chain Lake Road | No |
| Stanwood UGA | | | | | |
| (STAN1) City of Stanwood | Add 18 acres to the UGA that is owned by the city and a utility and within the floodplain, retain RCF | N/A | N/A | North of SR532 and bounded on the west by the Stillaguamish River | No |

| Docket Applicant | UGA Boundary Change | Urban Infill | Other | Location | Recommend on Final Docket | |
|--------------------------------------|--|--|--|---|---------------------------|--|
| Southwest UGA | | | | | | |
| (SW8) Charles Austin | Add 116 acres (ULDR) to the east UGA boundary | N/A | N/A | Along both sides of 43 rd Ave.; north of Jewel Rd./196 th St. SE, south of 188 th St. SE, west of transmission lines | No | |
| (SW9) Norman Crooks | Add 165 acres (UMDR/UHDR to the east boundary of the UGA | N/A | N/A | Along both sides of 43 rd Ave., south of Jewel Rd./196 th St. SE, north of Maltby Rd., west of transmission lines | No | |
| (SW10) CS Real Estate Development | N/A | Redesignate 14 acres from UI to Urban Center with implementing zoning | N/A | SW corner of 183 rd St. SE and SR527 | YES | |
| (SW11) Todd McNeal | N/A | Redesignate 5 acres from ULDR to UMDR with implementing zoning | N/A | !6516 35 th Ave. SE | No | |
| (SW12) Mike Mietzner | N/A | N/A | Amend SCC 30.23.040(14) to increase the area eligible for higher density MFR development from 800' to 2000' east of SR99 ROW | The proposed code amendment would apply to a 497 acre area east of the SR99 ROW located between Everett city limits to the north and SR525 to the south | YES | |
| (SW13) Gerald Morrier | Add 250 acres (ULDR) to the north and east UGA boundary | N/A | N/A | Both sides of 156 th St. SE, south to 164 th St. SE, west to Sunset Rd. and transmission line | No | |
| | | | | | | |

| Docket Applicant | UGA Boundary Change | Urban Infill | Other | Location | Recommend on Final Docket |
|------------------------|--|--------------|--|---|------------------------------|
| (SW14) Janice Petrie | Add 10.75 acres (UMDR) to the east UGA boundary | N/A | N/A | South of Strumme Rd. and east of Sunset Rd. | No |
| (SW15) RNK Investments | Add 64 acres (UMDR) to the east UGA boundary | N/A | N/A | South of Strumme Rd., north of 169 th St. SE, west of Sunset Rd. | No |
| (SW16) Village Life | Add 116 (UMDR) to the east UGA boundary | N/A | N/A | Along both sides of 43 rd Ave.; north of Jewel Rd./196 th St. SE, south of 188 th St. SE, west of transmission lines | No |
| (SW17) Town of Woodway | Add two areas to the western boundary of the SWUGA: Part 1) map correction to add the Town's remaining incorporated area; and Part 2) map correction to add the deep water pier at Point Wells, redesignate to Urban Village, and extend the SWUGA boundary to the county line | N/A | Amend Woodway's MUGA boundary to be consistent with proposed SWUGA boundary changes | West of Woodway and Point Wells to the county jurisdictional line midway between the east and west shores of Puget Sound | Yes, Part 1 No, Part 2 |
| Rural Area | | | | | |
| (RURAL1) Van Dam Farms | N/A | N/A | Redesignate 78 acres from RR-10 to RR and rezone from A-10 to R-5 Delete GPP Objective | West of 67 th Ave. NE, east of Marysville UGA, south of 132 nd St. NE, north of 108 th St. NE | No |
| | | | LU6.D and Policy LU6.D.1 | | |

Docket XXI – Updated PDS Initial Evaluations Summary – 12/2/21

EXHIBIT # _____3.1.5A

MOT 21-147

| Docket Applicant | UGA Boundary Change | Urban Infill | Other | Location | Recommend on Final Docket |
|-------------------------------|--|--------------|---|---|----------------------------|
| Darrington UGA | | | | | |
| (DR1) Town of Darrington | Remove 262 acres (ULDR3/UI/PIU) from NW portion of UGA; Add 272 ac. (ULDR3/UI/PIU) to the NE boundary; and Add 20 ac. (ULDR3) to the SE boundary | N/A | N/A Removal area is the westerly portion of the UGA and north of SR 530; addition areas are north of the town along SR 530 and south of the town, west of Clear Creek Rd | | No |
| Lake Stevens UGA | | | | | |
| (LS1) City of Lake Stevens #1 | Add 296 acres (UI) to the north UGA boundary | N/A | N/A | North of SR 92 and city limits, east of SR 9 and south of 44 th St. NE | No |
| (LS2) City of Lake Stevens #2 | Add 3.42 acres (UI) to the east UGA boundary | N/A | N/A | Southeast corner of 28 th St. NE and Machias Rd. | Yes |
| (LS3) City of Lake Stevens #3 | Add 516 acres (ULDR) to the west UGA boundary | N/A | N/A | West of city limits, east of Sunnyside Blvd., south of Soper Hill Rd., north of SR 204 | No |
| (LS4) City of Lake Stevens #4 | Add 683 acres (ULDR/UCOM) to the south UGA boundary | N/A | N/A | South of city limits, west of 103 rd Ave. SE, north of 36 th St, SE, east of US 2 | No |
| (LS5) Glenn Gustafson | Add 81 acres (UI/UMDR/PIU) to the east UGA boundary | N/A | N/A | East of Machias Rd., south of 20 th St. NE | No |
| (LS6) Taylor McLaren | Add 287 acres (UMDR/UCOM) to the northeast UGA boundary | N/A | N/A | North of city limits and northwest of the intersection of SR 92 and Machias Rd. and east of 118 th and 123 rd Aves. | No |
| Maltby UGA | | | | | |
| (MALT1) John Vangemert | Add 11.75 acres (UI) to the southeast UGA boundary | N/A | N/A | South of 240 th St. SW, east of Snohomish-Woodinville Rd and adjacent to the King County line | No |

Docket XXI – Updated PDS Initial Evaluations Summary – 12/2/21

| Docket Applicant | UGA Boundary Change | Urban Infill | Other | Location | Recommend on Final Docket | |
|--------------------------------------|---|---|---|---|------------------------------|--|
| Marysville UGA | | | | | | |
| (MV1) Natural 9 Holdings | Add 141 acres (UMDR) to the east UGA boundary | N/A | <u>Delete</u> GPP Objective LU6.D and Policy LU6.D.1 | East of city limits, south of 132 nd St. NE and west of 67 th Ave. NE | No | |
| (MV2) Northpoint Development | Add 182.5 acres (UI) to the east UGA boundary | N/A | Delete GPP Objective LU6.D and Policy LU6.D.1 | North and east of city limits, north of 152 nd St. NE and west of 67 th Ave. NE | No | |
| Monroe UGA | | | | | | |
| (MON1) Wade Edelbrock | Add 87 acres (ULDR) to the north UGA boundary | N/A | N/A | North of city limits and northeast of Chain Lake Road | No | |
| (MON2) Davis-Johnson | Add 22 acres (ULDR) to the north UGA boundary | N/A | N/A | North of city limits and west of Chain Lake Road | No | |
| Stanwood UGA | | | | | | |
| (STAN1) City of Stanwood WITHDRAWN | Add 18 acres (PIU/retain RCF) to the west UGA boundary | N/A | N/A | North of SR 532 and the city limits and bounded on the west by the Stillaguamish River | No | |
| Southwest UGA | | | | | | |
| (SW8) Charles Austin | Add 116 acres (ULDR) to the east UGA boundary | N/A | N/A | Along both sides of 43 rd Ave.; north of Jewel Rd./196 th St. SE, south of 188 th St. SE, west of transmission lines | No | |
| (SW9) Norman Crooks | Add 165 acres (ULDR/UMDR/UHDR) to the east UGA boundary | N/A | N/A | Along both sides of 43 rd Ave., south of Jewel Rd./196 th St. SE, north of Maltby Rd., west of transmission lines | No | |
| (SW10) CS Real Estate Development | N/A | Redesignate 14 acres from UI to Urban Center with implementing zoning | N/A | SW corner of 183 rd St. SE and SR 527 | Yes | |
| (SW11) Todd McNeal | N/A | Redesignate 5 acres from ULDR to UMDR with implementing zoning | N/A | West side of 35 th Ave. SE, south of 164 th St. SE and north of 168 th St. SE | Yes | |

Docket XXI – Updated PDS Initial Evaluations Summary – 12/2/21

| Docket Applicant | UGA Boundary Change | Urban Infill | fill Other Location | | Recommend on Final Docket | |
|------------------------|--|--------------|--|---|------------------------------|--|
| (SW12) Mike Mietzner | N/A | N/A | Amend SCC 30.23.040(14) to increase area eligible for higher density MFR development from 800' to 2000' east of SR99 ROW | The proposed code amendment would apply to the area east of the SR99 ROW located between Everett city limits to the north and SR525 to the south | Yes | |
| (SW13) Gerald Morrier | Add 250 acres (ULDR) to the north and east UGA boundary | N/A | N/A | Both sides of 156 th St. SE, north of 164 th St. SE, west to Sunset Rd. and transmission line | No | |
| (SW14) Janice Petrie | Add 10.75 acres (UMDR) to the east UGA boundary | N/A | N/A | South of Strumme Rd. and east of Sunset Rd. | <u>Yes</u> | |
| (SW15) RNK Investments | Add 64 acres (UMDR) to the east UGA boundary | N/A | N/A | South of Strumme Rd., north of 169 th St. SE, east of Sunset Rd. | No | |
| (SW16) Village Life | Add 116 acres (UMDR) to the east UGA boundary | N/A | N/A | Along both sides of 43 rd Ave.; north of Jewel Rd./196 th St. SE, south of 188 th St. SE, west of transmission lines | No | |
| (SW17) Town of Woodway | Part 1) Add remaining portion of the Town limits within Puget Sound to the SWUGA; 2) Expand SWUGA boundary adjacent to unincorporated Point Wells west to the county line in Puget Sound | N/A | Amend Woodway's MUGA boundary to be consistent with proposed UGA boundary change | West of Woodway and Point Wells to the county jurisdictional line in Puget Sound | Yes – Part 1 No – Part 2 | |
| Rural Area | | | | | | |
| (RURAL1) Van Dam Farms | L1) Van Dam Farms N/A N/A N/A Redesignate 78 acres from RR-10 to RR and rezone from A-10 to R-5 Delete GPP Objective LU6.D and Policy LU6.D.1 West of 67 th Ave. NE, east of Marysville UGA, south of 132 nd St. NE | | No | | | |

SNOHOMISH COUNTY COUNCIL



EXHIBIT # 3.2.1

FILE MOT 21-147

Committee: Planning Report by: Geoffrey Thomas

ECAF: 2021-0067 Chief of Staff

Proposal: Mot 21-147 **Date:** 05/04/21

Consideration

The proposed motion, when an attachment is amended, will approve those proposals that PDS will process further and review in greater detail. By December 2021, PDS would return a recommendation to Council on those proposals to include in Final Docket XXI. Following a public hearing in January 2022, Council would consider approving the final proposals that would be considered in 2024 as part of the 2024 GMA Comprehensive Plan Update.

Background

Snohomish County Code Chapter 30.74,1 "Growth Management Act Public Participation Program Docketing," is established to provide the framework for persons to propose amendments to the County's comprehensive plan and development regulations that can be submitted to the County for consideration. Under the docket framework, Snohomish County can consider and adopt non-County initiated "major" proposals every four years and non-County initiated "minor" proposals every two years. "Major" proposals are proposals that would alter boundaries of urban growth areas, add significant population or employment capacity, have significant environmental or capital facilities impacts, or propose significant policy changes. "Minor" proposals are all other types of proposals that do not meet the definition of "major" proposals.

On or before October 30, 2020, Snohomish County's Department of Planning and Development Services (PDS) received twenty-four, non-county initiated docket proposals. PDS staff has prepared a PowerPoint Presentation within which staff provides a summary and evaluation of each proposal. Staff will present the twenty-four proposals at Planning Committee on 05/04/21. Within the presentation, staff will describe how each proposal conforms to applicable initial review criteria.²

Based on reviewing applicable initial review criteria, PDS recommends that three of the proposals be moved forward for further processing; those proposals are: (SW10) CS Real Estate, (SW12) Mietzner, and (SW17 Part 1) Town of Woodway. The County Council may add or remove proposals to be moved on for further staff review as the Council considers approving Motion 21-147. Those proposals that are moved on for further review will be evaluated based on draft 2044 growth targets and the buildable lands report in the fall of 2021. An updated Docket XXI recommendation will be presented to the Council in December 2021. Following a public hearing in January 2022, Council will determine which proposals will be placed on the Final Docket XXI for further review with the 2024 Plan Update.

¹ Link: ch. 30.74 Growth Management Act Public Participation Program Docketing | Snohomish County Code

² Link: https://snohomish.county.codes/SCC/30.74.030 and https://snohomish.county.codes/SCC/30.74.040

Current Proposal

The proposed motion includes a two-page attachment listing twenty-four proposals. The listing is displayed in a table format with the final two column headings as "Place on Final Docket" and "Do Not Process Further." The two final columns are blank for each proposal. Before the motion can be acted upon, Council would provide direction to staff or offer amendments to a main motion to add an "X" in the appropriate column for each proposal. For example, to approve PDS staff's recommendation, Council could provide direction to add an "X" under "Place on Final Docket" for SW10, SW12, and SW17 Part 1 and to add an "X" under "Do Not Process Further" for all other proposals.

The proposed motion would approve the proposals that would move forward for further review by PDS staff. After additional review, PDS would make a recommendation on those proposals to Council in December 2021 before Council holds a public hearing in January 2022 to determine whether proposals will be placed on Final Docket XXI for further review with the 2024 Comprehensive Plan Update.

Handling: NORMAL.

Approved-as-to-form: N/A.

Risk Management: APPROVE.

Executive Recommendation: APPROVE.

Request: Move to GLS on 05/12/21 to consider taking action.

EXHIBIT # 3.2.2

FILE MOT 21-147

Docket XXI Comprehensive Plan Amendments Initial Evaluation

Motion 21-147
Snohomish County Council Planning Committee
May 4, 2021



Comprehensive Plan Amendment Process

- The Growth Management Act (GMA) allows changes to a comprehensive plan no more frequently than once per year with limited exceptions.
- The GMA also requires a process (the docket) for citizens and non-county agencies to propose amendments to the comprehensive plan.
- Snohomish County adopts county-initiated plan amendments annually.
- Snohomish County docket (non-county initiated) adopted every two or four years depending if minor or major docket cycle.



Snohomish County Docket Cycles

Major Dockets

- Include proposals that:
 - ➤ Alter UGA boundaries
 - ➤ Add significant population or employment capacity
 - ➤ Have significant environmental or capital facilities impacts
 - ➤ Propose significant policy change
- Final action occurs every four years

Minor Dockets

- All docket proposals that are not considered major
- Final action within two years if a minor docket cycle
- Final action every four years if part of a major docket cycle



Snohomish County Initial Docket XXI Process

1

PDS completes initial docket review & recommendations by end of 1st quarter 2021

2

PDS briefs County Council on Docket XXI recommendations – May 2021

3

PDS re-reviews docket proposals based on draft 2044 Growth targets/BLR - Fall 2021

4

PDS briefs County Council on updated Docket XXI recommendations - December 2021

5

County Council holds January 2022 public hearing and determines proposals to be placed on Final Docket XXI for further review with 2024 Plan Update



2024 GMA Update Project Timeline (Tentative)

| # | Project/Task | 2021 | 2022 | 2023 | 2024 |
|----|--|------|------|------|------|
| 1 | Buildable Lands Report | | | | |
| 2 | Countywide Planning Policy Update | | | | |
| 3 | 2044 Initial Growth Targets | | | | |
| 4 | Set the Final Docket | | | | |
| 5 | Office of Financial Management Issues 2024-2044 Forecast | | | | |
| 6 | Compliance Review | | | | |
| 7 | Comprehensive Plan Policy Review | | | | |
| 8 | SEPA Review Process | | | | |
| 9 | Planning Commission Briefings and Hearings | | | | |
| 10 | County Council Process | | | | |
| 11 | Public Participation | | | | |
| 12 | Urban Core Subarea Plan Element | | | | |

Snohomish County Docket XXI

<u>Twenty-four</u> docket proposals to amend the county's GMA comprehensive plan and implementing zoning and regulations

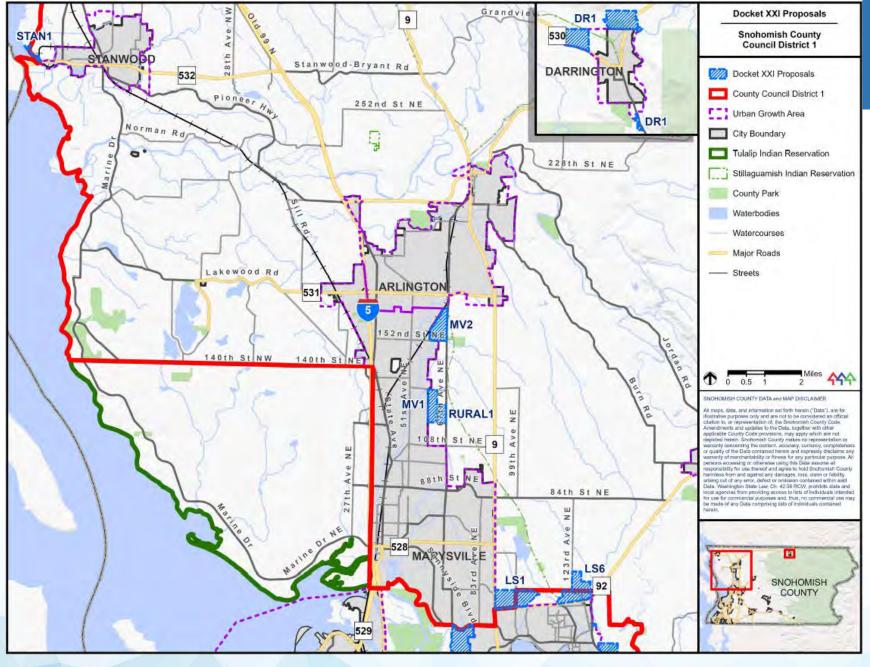
Twenty UGA expansions

Two Urban infills

One development code amendment

<u>One</u> major policy deletion/increase rural population capacity





District 1 Docket XXI Proposals

DR1 – Town of Darrington

LS1 – City of Lake Stevens

LS6 - McLaren

MV1 – Natural 9 Holdings

MV2 – Northpoint Dev.

RURAL1 – Van Dam Farms

STAN1 – City of Stanwood

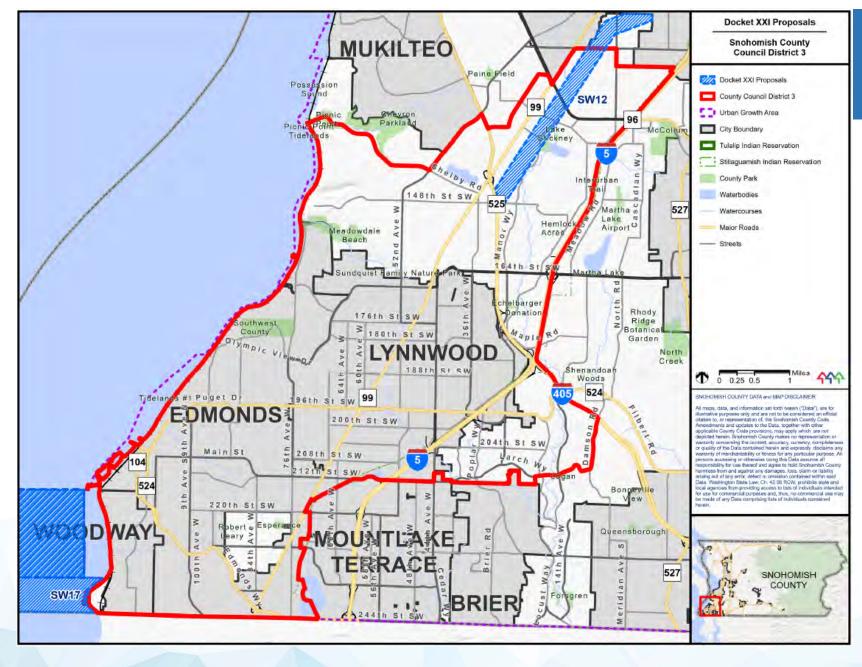


Docket XXI Proposals Snohomish County Council District 2 Docket XXI Proposals County Council District 2 108th St NE 9 Urban Growth Area City Boundary Tulalip Indian Reservation 84th St NE County Park Waterbodies Watercourses MARYSVILE E Major Roads - Streets STEVENS 0 0.5 1 SNOHOMISH COUNTY DATA and MAP DISCLAIMER All maps, data, and information set forth herein ("Data"), are for illustrative purposes only and are not to be considered an official tation to, or representation of, the Snohomish County Code. nendments and updates to the Data, together with other applicable County Code provisions, may apply which are not depicted herein. Snohomish County makes no representation or warranty concerning the content, accuracy, currency, completened or quality of the Data contained herein and expressly disclaims any warranty of merchantability or fitness for any particular purpose. All 60th St SE sponsibility for use thereof and agree to hold Snobmish County immess from and against any damages, loss, claim or liability local agencies from providing access to lists of individuals intende SNOHOMISH Marsh R MUKILTEO SNOHOMISH COUNTY

District 2 Docket XXI Proposals

LS3 – City of Lake Stevens SW12 – Mietzner



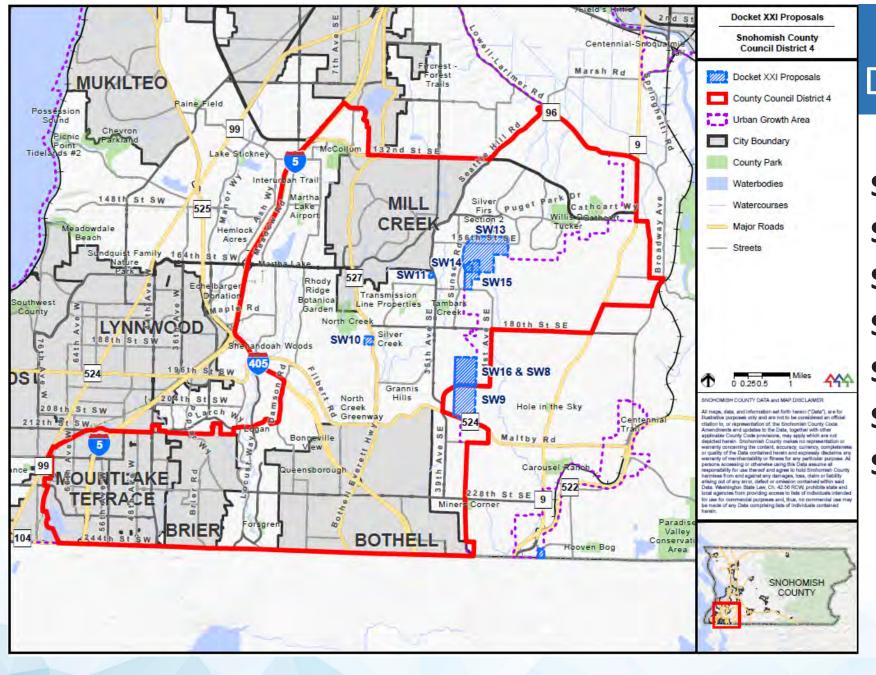


District 3 Docket XXI Proposals

SW12 – Mietzner

SW17 - Town of Woodway





District 4 Docket XXI Proposals

SW8 - Austin

SW10 - CS Real Estate

SW11 – McNeal

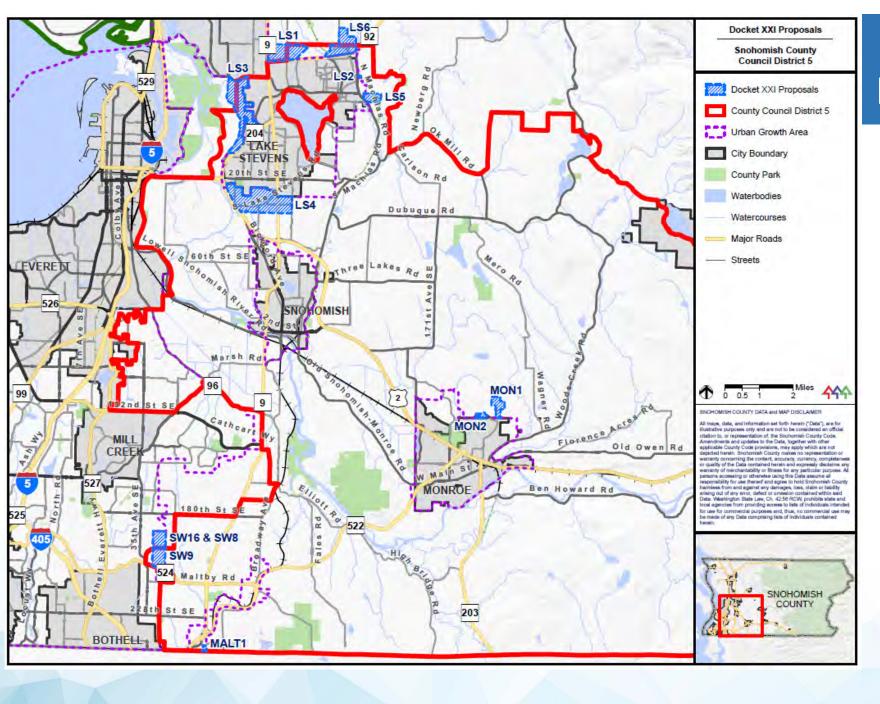
SW13 – Morrier

SW14 - Petrie

SW15 – RNK Investments

SW16 – Village Life





District 5 Docket XXI Proposals

LS1 – City of Lake Stevens

LS2 -City of Lake Stevens

LS3 – City of Lake Stevens

LS4 – City of Lake Stevens

LS5 – Gustafson

LS6 - McLaren

MALT1 – Vangemert

MON1 – Edelbrock

MON2 – Davis/Johnson

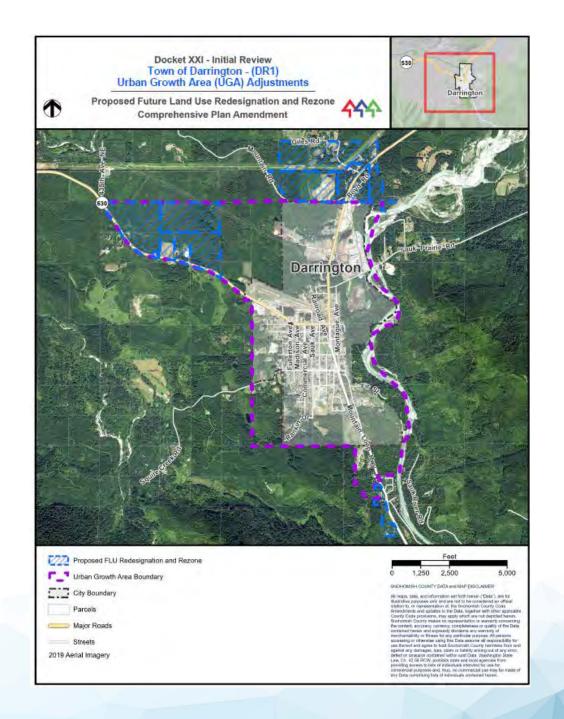
SW9 - Crooks

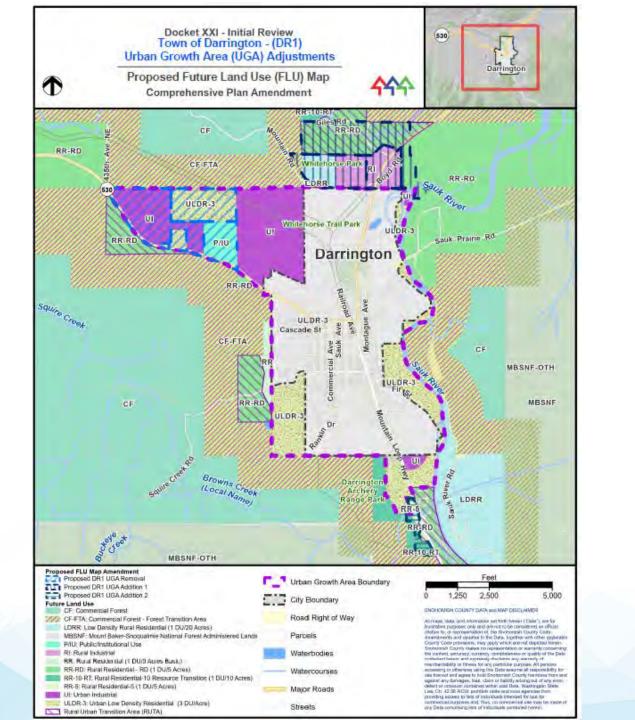


Town of Darrington (DR1)

Docket Proposal

- Proposed Darrington UGA adjustment.
- Remove 262 acres (ULDR-3/UI/PIU) from NW portion of the UGA.
- Add 272 acres (ULDR3/UI/PIU) to the NE UGA boundary.
- Add 20 acres (ULDR3) to the SE UGA boundary.







Town of Darrington (DR1)

Key PDS Evaluation Findings

- DR1 is <u>inconsistent</u> with the GMA, MPPs and CPPs
- The DR1 proposal is not a UGA adjustment and would increase the Darrington UGA population by 399.
- Only 7.6% of additional Darrington UGA population capacity has been used since 2015 and has not reached the CPP 50% threshold.
- Darrington is not a High-Capacity Transit Community and the proposal is not consistent with the Regional Growth Strategy to avoid adding capacity to areas not served by HCT.

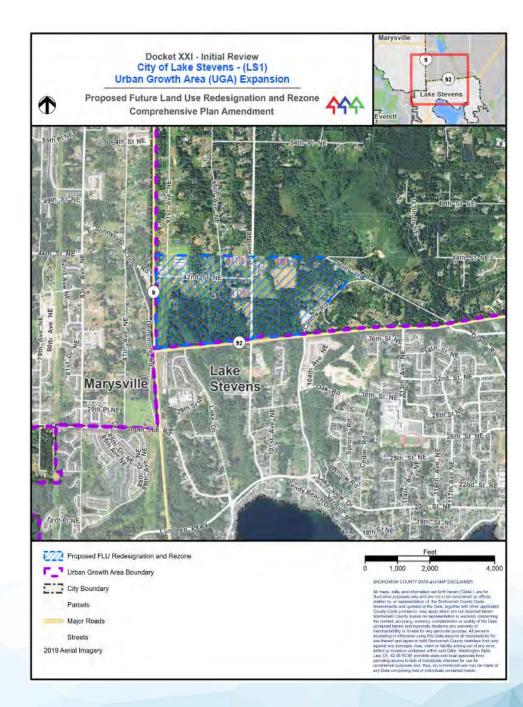


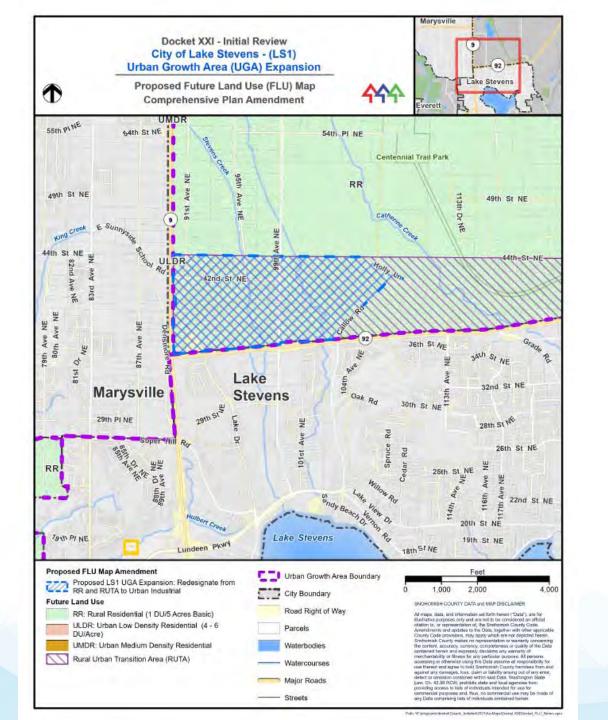


City of Lake Stevens (LS1)

Docket Proposal

- Proposed Lake Stevens UGA expansion.
- Add 296 acres to the north UGA boundary and redesignate to Urban Industrial.
- The LS1 site contains significant Critical Areas including Stevens Creek and a 40 acre inventoried wetland.
- The site is accessed by two state highways (SR 92 and SR 9), 99th Ave NE, and 42ndSt NE.
- The LS1 site is not served by sewer and is not located within the adjacent Lake Stevens Sewer District.








City of Lake Stevens (LS1)

Key PDS Evaluation Findings

- LS1 is inconsistent with the GMA, MPPs and CPPs.
- LS1 has not demonstrated that urban transportation improvements are available or programmed to serve the proposal site as required by the GMA.
- LS1 contributes additional traffic impacts to SR 9, SR 92, SR 204 and the US 2 Trestle which are at overcapacity. Rural two-lane roads that access the site were not designed to accommodate urban traffic that would be generated by LS1
- Only 29.5% of additional UGA employment capacity has been used since 2015 and has not reached the CPP 50% threshold.
- Lake Stevens is not a High-Capacity Transit Community and the proposal is not consistent with the Regional Growth Strategy to avoid adding capacity to areas not served by HCT.

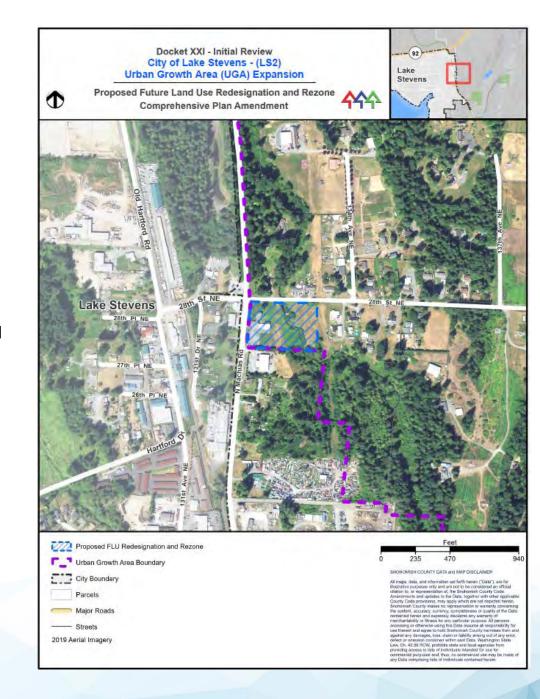


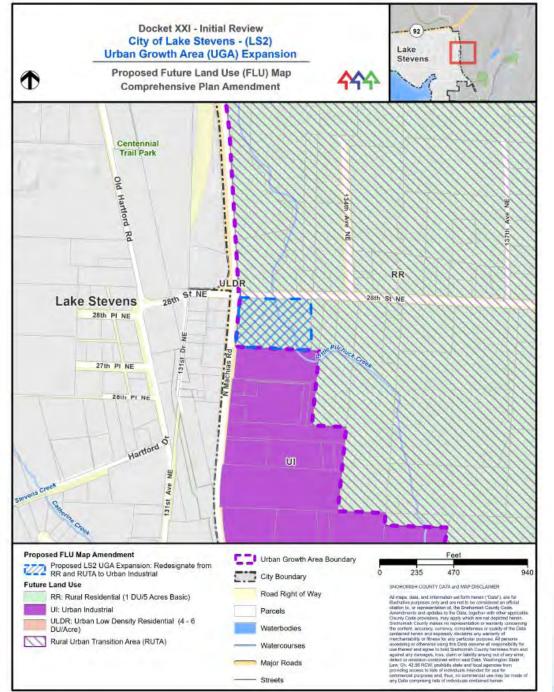


City of Lake Stevens (LS2)

Docket Proposal

- Proposed Lake Stevens UGA expansion.
- Add 3.42 acres to the east UGA boundary and redesignate to Urban Industrial.
- Critical Areas on the site include Little Pilchuck Creek, a salmon-bearing stream and shoreline of statewide significance, and associated wetlands.
- Site is accessed by North Machias Road and 28th St. NE. Site is not served by sewer and is no located within the nearby Lake Stevens Sewer District.







The William State Committee of the Commi

City of Lake Stevens (LS2)

Key PDS Evaluation Findings

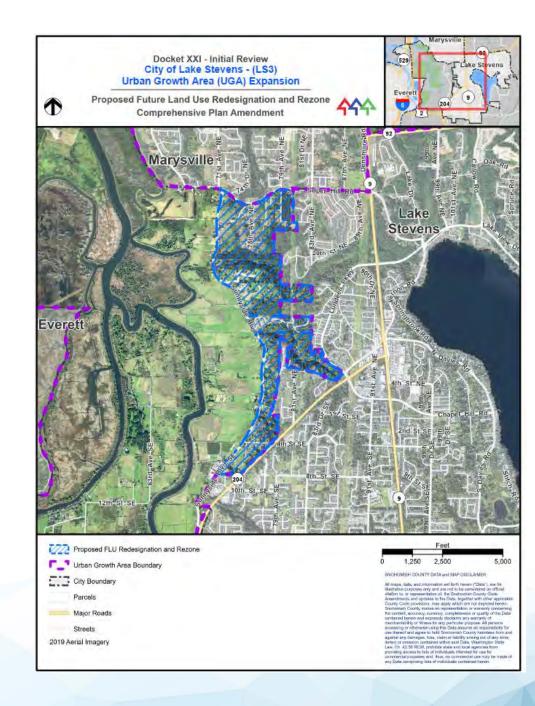
- LS2 is inconsistent with the GMA, MPPs and CPPs.
- LS2 has not demonstrated that urban transportation improvements are available or programmed to serve the proposal site as required by the GMA.
- LS2 contributes to traffic impacts on SR 9, SR 92, SR 204 and the US 2 Trestle
 which are at overcapacity. North Machias Road was not designed to
 accommodate urban traffic that would be generated by LS2.
- Only 29.5% of additional UGA employment capacity has been used since 2015 and has not reached the CPP 50% threshold.
- Lake Stevens is not a High-Capacity Transit Community and the proposal is not consistent with the Regional Growth Strategy to avoid adding capacity to areas not served by HCT.

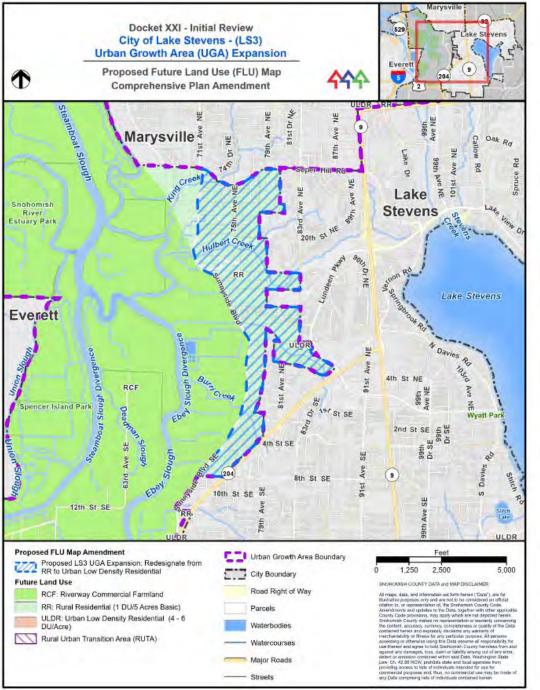




City of Lake Stevens (LS3)

- Proposed Lake Stevens UGA expansion.
- Add 516 acres to the west UGA boundary and redesignate to Urban Low Density Residential.
- Critical Areas on the site include steep slopes, several fish-bearing streams and associated wetlands.
- Primary access is by Sunnyside Blvd, Soper Hill Road and Vernon Road.
- The majority of the site is not served by sewer and not located within the nearby Lake Stevens Sewer District
 - The exception is the grandfathered Valtera View Estates subdivision which has district sewer service.







Polic Wigningsonhidesholl Doorts Indianal 2017 Av Map (Chebal XXII belled PLV Series open

City of Lake Stevens (LS3)

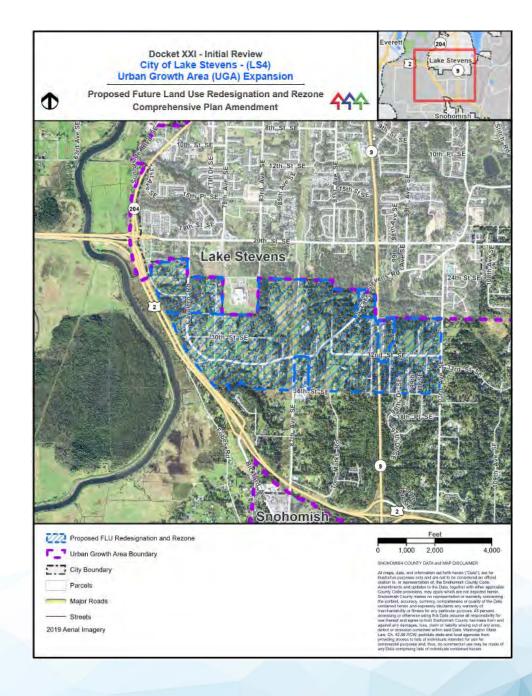
- LS3 is <u>inconsistent</u> with the GMA, MPPs and CPPs.
- LS3 proposal has not demonstrated that urban transportation improvements are available or programmed to serve the proposal site as required by the GMA.
- LS3 contributes to traffic impacts on SR 9, SR 92, SR 204 and the US 2 Trestle
 which are at overcapacity. Rural roads that access the site were not designed
 to accommodate urban traffic that would be generated by LS3 including
 Sunnyside Blvd.
- Only 32.4% of additional UGA population capacity has been used since 2015 and has not reached the CPP 50% threshold.
- Lake Stevens is not a High-Capacity Transit Community and the proposal is not consistent with the Regional Growth Strategy to avoid adding capacity to areas not served by HCT.

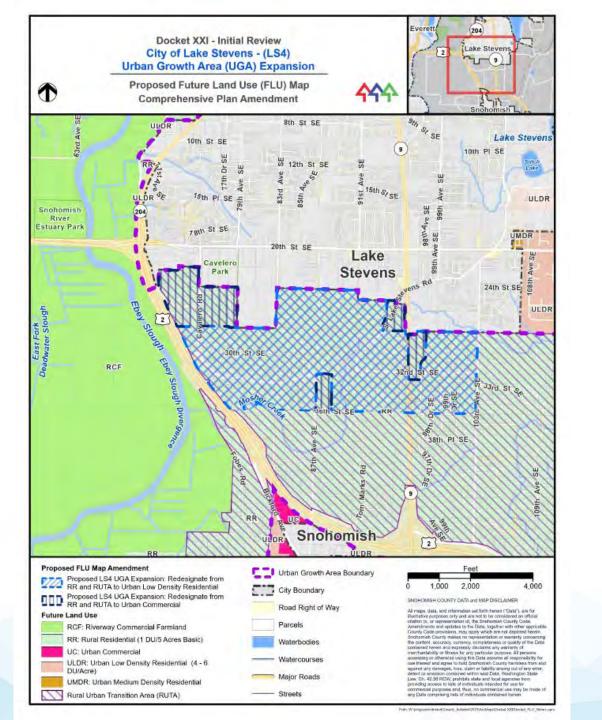




City of Lake Stevens (LS4)

- Proposed Lake Stevens UGA expansion.
- Add 683 acres to the south UGA boundary and redesignate to Urban Low Density Residential and Urban Commercial.
- Critical Areas on the site include one fish-bearing stream, several wetlands, and small areas of steep slopes.
- Primary access includes Cavalero Rd., South Lake Stevens Rd., and State Route 9.
- The site is not served by sewer and not located within the Lake Stevens Sewer District.







City of Lake Stevens (LS4)

- LS4 is inconsistent with the GMA, MPPs and CPPs.
- LS4 has not demonstrated that urban transportation improvements are available or programmed to serve the proposal site as required by the GMA.
- LS4 contributes to traffic impacts on SR 9 and the US 2 Trestle which are at overcapacity. Impacted county rural roads were not designed to accommodate urban traffic that would be generated by the LS4 proposal.
- Only 32.4% of additional UGA population capacity and 29.5% of additional employment capacity have been used since 2015 and have not reached the CPP 50% thresholds.
- Lake Stevens is not a High-Capacity Transit Community and the proposal is not consistent with the Regional Growth Strategy to avoid adding capacity to areas not served by HCT.

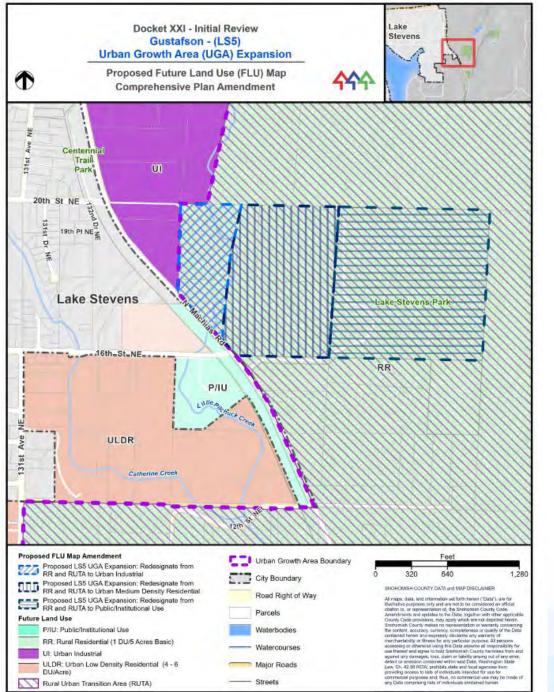




City of Lake Stevens (LS5)

- Proposed Lake Stevens UGA expansion.
- Add 81 acres to the east UGA boundary and redesignate to Urban Industrial, Urban Medium Density Residential and Public/Institutional Use.
- Critical Areas on the site include Little Pilchuck Creek, classified as a shoreline of statewide significance and a salmon-bearing stream, and several wetlands.
- Primary access is provided by North Machias Road and 20th Street NE. Non-motorized access provided by the Centennial Trail located west of the site.
- The site is not served by sewer and not located within the Lake Stevens Sewer District.







NAC WARRANTE STATE COMPANY AND ADMINISTRATION OF STATE OF

City of Lake Stevens (LS5)

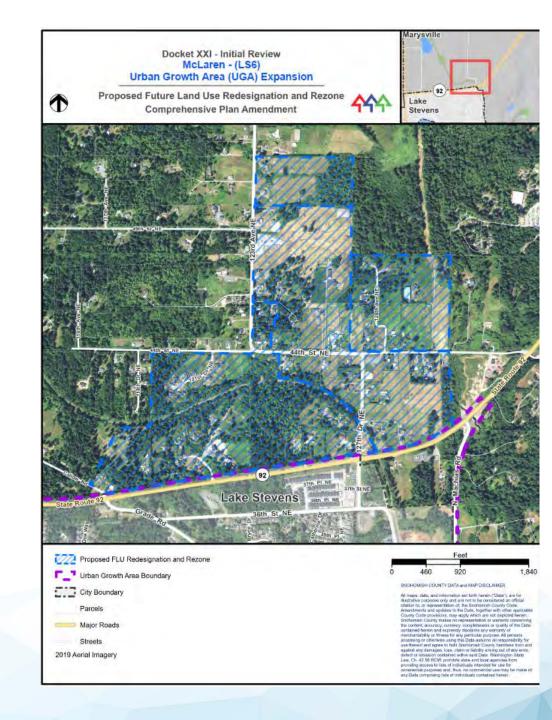
- LS5 is <u>inconsistent</u> with the GMA, MPPs and CPPs.
- LS5 has not demonstrated that urban transportation improvements are available or programmed to serve the proposal site as required by the GMA.
- LS5 contributes to traffic impacts on SR 9, SR 92, SR 204 and the US 2 Trestle
 which are at overcapacity. North Machias Road was not designed to
 accommodate urban traffic that would be generated by LS5.
- Only 32.4% of additional UGA population capacity and 29.5% of additional employment capacity has been used since 2015 and have not reached the CPP 50% thresholds.
- Lake Stevens is not a High-Capacity Transit Community and the proposal is not consistent with the Regional Growth Strategy to avoid adding capacity to areas not served by HCT.

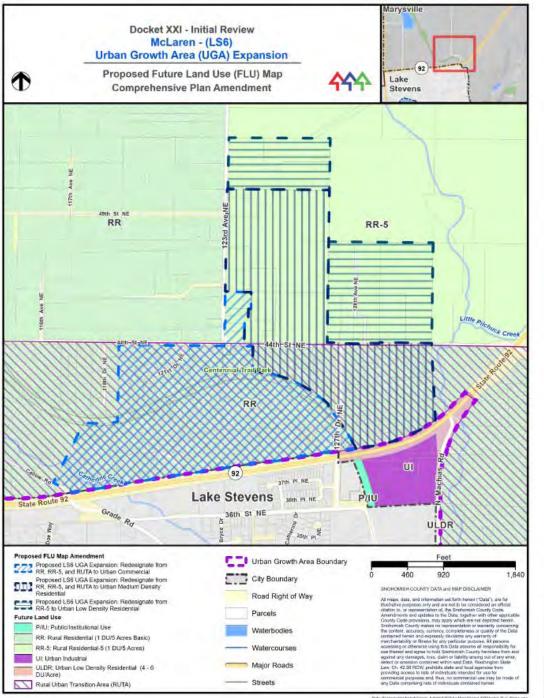




City of Lake Stevens (LS6)

- Proposed Lake Stevens UGA expansion.
- Add 287 acres to the north UGA boundary and redesignate to Urban Medium Density Residential and Urban Commercial.
- Critical Areas on the site include Catherine Creek, a fish-bearing stream, and several significant wetlands. Little Pilchuck Creek, classified as a shoreline of statewide significance and a salmon-bearing stream, flows parallel to the east boundary of the proposal site.
- Primary access to LS6 is provided by SR 9, SR92, 44 St. NE and 123rd Ave. NE.
 The Centennial Trail bisects the middle of the proposal site.
- The site is not served by sewer and is not located within the Lake Stevens Sewer District.







City of Lake Stevens (LS6)

- LS6 is <u>inconsistent</u> with the GMA, MPPs and CPPs.
- LS6 has not demonstrated that urban transportation improvements are available or programmed to serve the proposal site as required by the GMA.
- LS6 will contribute to over capacity conditions on SR 9, SR 92, SR 204 and the US 2 Trestle. The rural two-lane roads that serve the site were not designed to accommodate urban traffic that would be generated by LS6.
- Only 32.4% of additional UGA population capacity and 29.5% of additional employment capacity has been used since 2015 and have not reached the CPP 50% thresholds.
- Lake Stevens is not a High-Capacity Transit Community and the proposal is not consistent with the Regional Growth Strategy to avoid adding capacity to areas not served by HCT.





John Vangemert (MALT1)

- Proposed Maltby UGA expansion.
- Add 11.75 acres to the southeast UGA boundary and redesignate to Urban Industrial.
- Critical Areas on the site include steep slopes greater than 33% and a non-fish habitat stream.
- A designated open space tract owned by the City of Woodinville is directly south of the site. Northshore School district property is located east of the site on the old Wellington Hills golf course.
- Public road access to the site is provided by 240th St. SE, a rural minor collector.
 The site is within one-half mile of Snohomish-Woodinville Road.
- The site is outside of and adjacent to sewer service provided by the Cross Valley Water District.








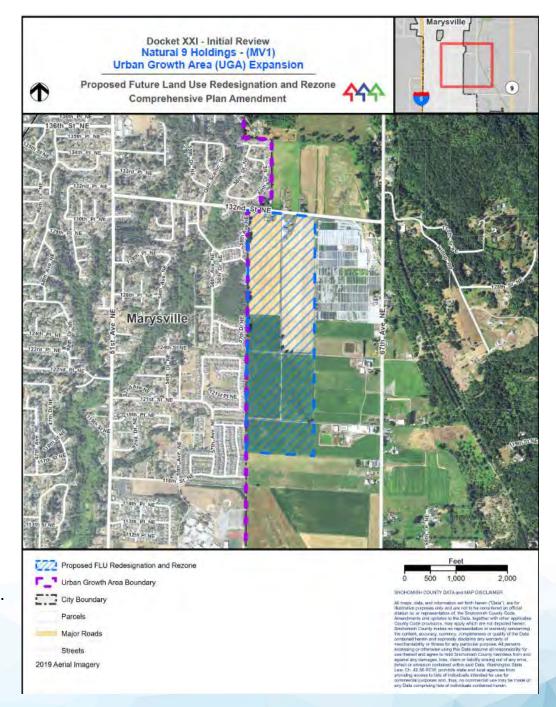
John Vangemert (MALT1)

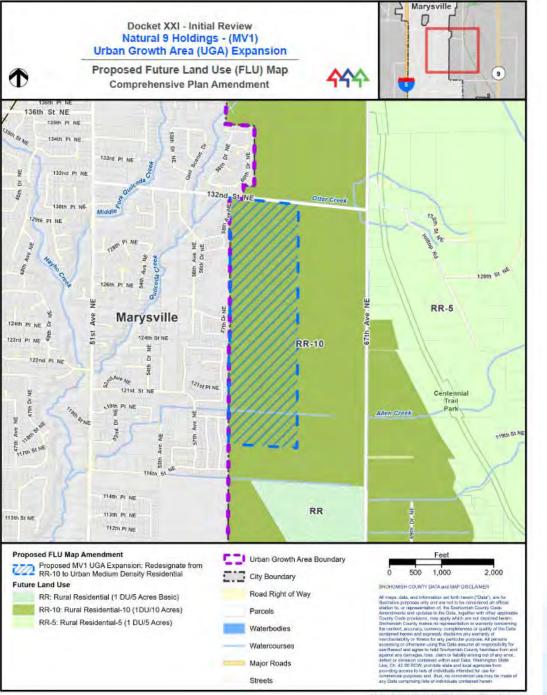
- MALT1 is <u>inconsistent</u> with the GMA, MPPs and CPPs.
- MALT1 has not demonstrated that urban transportation improvements are available or programmed to serve the proposal site as required by the GMA.
- MALT1 will contribute to traffic congestion issues particularly on Snohomish-Woodinville Road which is operating at ultimate capacity due to constraints preventing capacity improvements.
- Expanding Maltby UGA employment capacity is inconsistent with the Regional Growth Strategy as this UGA is not identified as a high-capacity transit community.
- Proposal inconsistent with MPPs that direct the county to first optimize industrial development within existing urban areas.
- Only .03% of additional Maltby UGA employment capacity has been used since 2015 and has not reached the CPP 50% threshold.



Natural 9 Holdings (MV1)

- Proposed Marysville UGA expansion and repeal of GPP Objective LU 6.D and Policy
 6.D.1 supporting RR-10 designation
- Add 141 acres to the east UGA boundary and redesignate from RR-10 to Urban Medium Density Residential.
- RR-10 designation adopted to maintain the large parcel pattern in the Arlington/Marysville area east of I-5 to preserve small farms and low-density rural uses
- Critical Areas on the site consist of an east-west channeled seasonal tributary of Quilceda Creek. The site has a high groundwater table.
- The proposal site is primarily accessed by 132nd St. NE. A key off-site county road serving the site is 67th Ave. Both are rural two-lane roads.
- The site is not served by sewer. The nearest sewer provider is the City of Marysville.







Natural 9 Holdings (MV1)

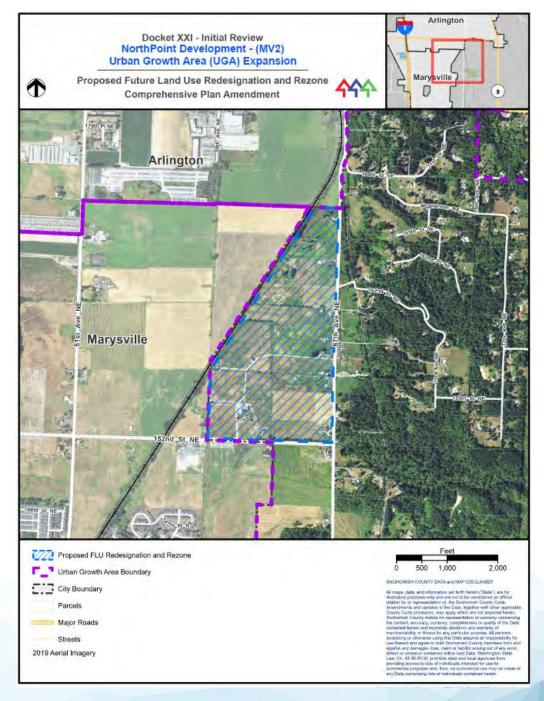
- MV1 is inconsistent with the GMA, MPPs and CPPs.
- MV1 has not demonstrated that urban transportation improvements are available or programmed to serve the proposal site as required by the GMA.
- MV1 would further impact forecasted traffic congestion on SR 531 and SR 9. The two rural county roads serving the site were not designed to accommodate urban traffic that would be generated by MV1.
- Only 20.8% of additional Marysville UGA population capacity has been used since 2015 and has not reached the CPP 50% threshold.
- Repealing the objective and policy support for the RR-10 would result in greater pressure to convert these designated areas to higher density rural residential designations and zoning and encourage rural sprawl.
- Increasing rural densities is inconsistent with the Regional Growth Strategy directive to reduce the county's rural population growth target.

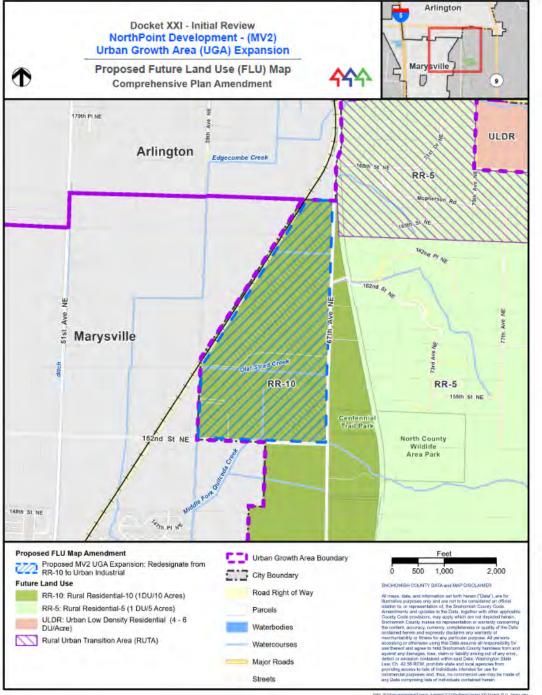




NorthPoint Development (MV2)

- Proposed Marysville UGA expansion and repeal of GPP Objective LU 6.D and Policy 6.D.1 supporting RR-10 designation
- Add 182.5 acres to the east UGA boundary and redesignate from RR-10 to Urban Industrial.
- RR-10 designation adopted to maintain the large parcel pattern in the Arlington/Marysville area east of I-5 to preserve small farms and low-density rural uses
- Critical Areas on the site include the middle fork of Quilceda Creek, several wetlands and a high groundwater table.
- The proposal site is primarily accessed by 152nd St. NE and 67th Ave. Both are rural two-lane roads.
- The site is not served by sewer. The nearest sewer provider is the City of Marysville.







NorthPoint Development (MV2)

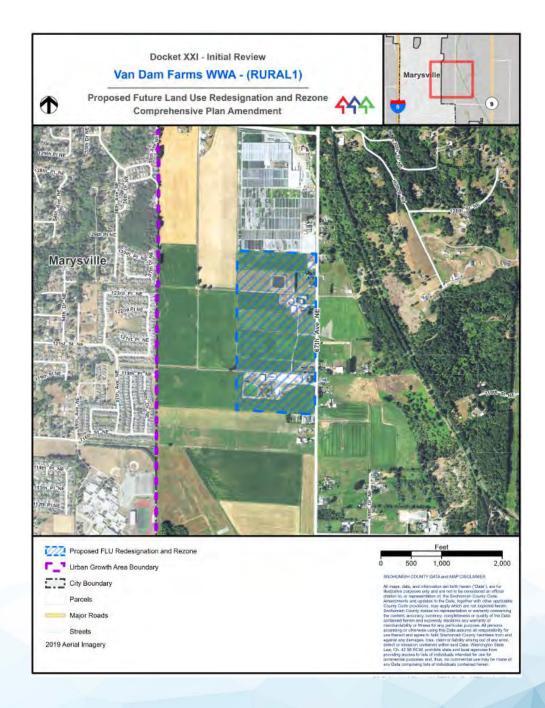
- MV2 is inconsistent with the GMA, MPPs and CPPs.
- MV2 has not demonstrated that urban transportation improvements are available or programmed to serve the proposal site as required by the GMA.
- MV2 would further impact forecasted traffic congestion on SR 531 and SR 9. The two
 rural county roads serving the site were not designed to accommodate urban traffic
 that would be generated by MV2.
- Only 7.1% of additional Marysville UGA employment capacity has been used since 2015 and has not reached the CPP 50% threshold.
- Repealing the objective and policy support for the RR-10 would result in greater pressure to convert these designated areas to higher density rural residential designations and zoning and encourage rural sprawl.
- Increasing rural densities is inconsistent with the Regional Growth Strategy directive to reduce the county's rural population growth target.





Van Dam Farms (RURAL1)

- Proposed Redesignation of 78 acres from Rural Residential-10 to Rural Residential (1 DU per 5 acres Basic) and rezone from A-10 to R-5; and
- Repeal of GPP Objective LU 6.D and Policy 6.D.1 supporting the RR-10 designation
- RR-10 designation adopted to maintain the large parcel pattern in the Arlington/Marysville area east of I-5 to preserve small farms and low-density rural uses
- Critical Areas on the site include several wetlands, a channeled stream with fish habitat which flows south into Allen Creek, and a high groundwater table.
- The only direct access to the site is 67th Ave NE, a rural minor arterial.



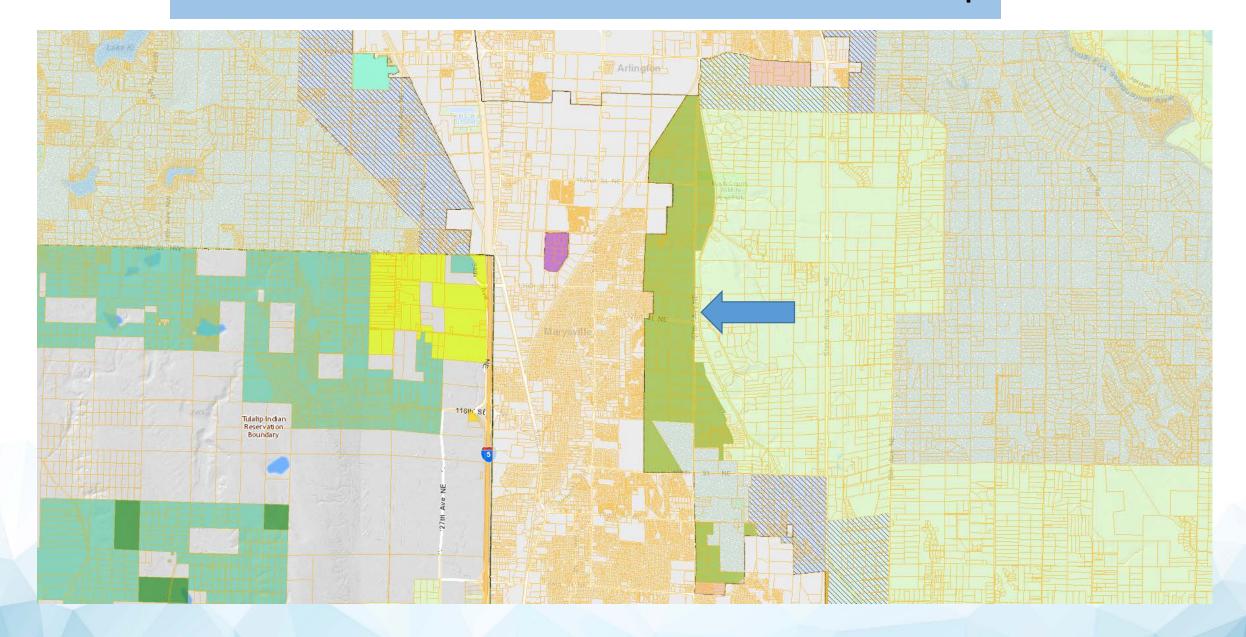
Van Dam Farms (RURAL1)

- RURAL1 is inconsistent with the GMA, MPPs and CPPs.
- RURAL1 would encourage rural sprawl, lessen the protection of rural character, and impact rural levels of service by allowing greater rural residential density (GMA).
- Increasing rural densities is inconsistent with the Regional Growth Strategy directive to reduce the county's rural population growth target from 7.9% to 4.5%.
- The intent of the RR-10 plan designation is to maintain the larger parcel pattern to protect existing farms and require a lower intensity of rural development where critical areas occur in the Quilceda-Allen drainage basin.
- Maintaining the ten-acre minimum rural lot size promotes rural scale specialty agricultural operations consistent with the current trend to smaller sized farms in Snohomish County, according to the 2017 USDA survey.



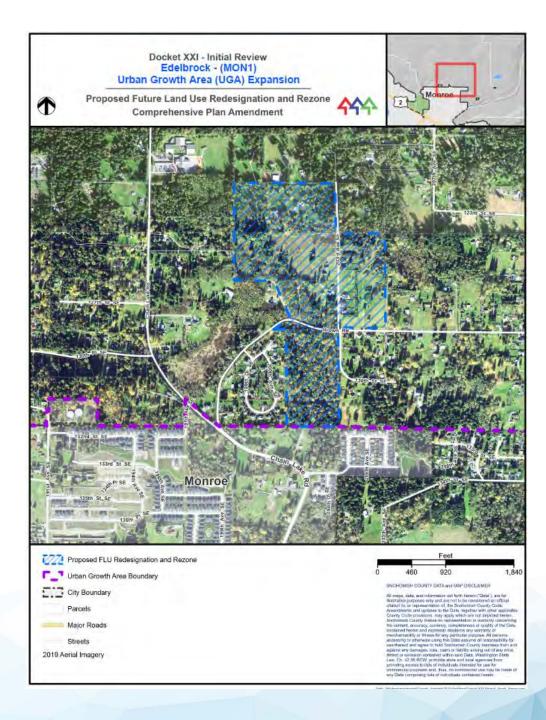


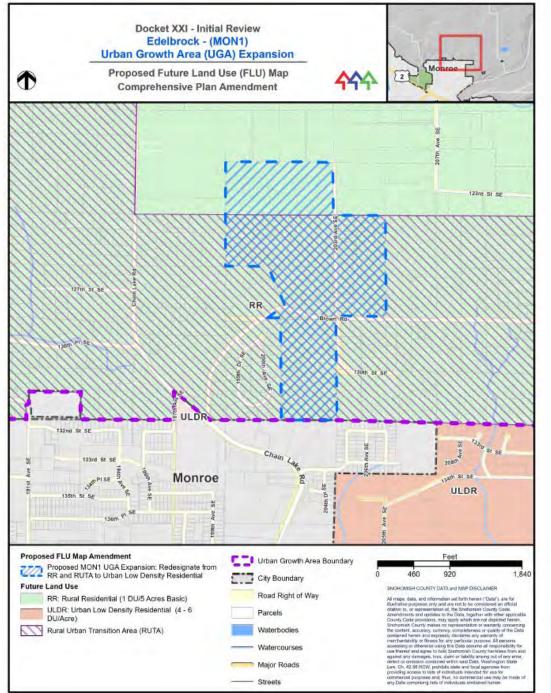
Rural Residential-10 – Future Land Use Map



Wade Edelbrock (MON1)

- Proposed Monroe UGA expansion.
- Add 87 acres to the north UGA boundary and redesignate to Urban Low Density Residential.
- Critical Areas on the MON1 site include several areas of steep slopes and wetlands.
- Primary access to MON1 site is provided by Brown Road which connects to Chain Lake Road. Key state routes serving the proposal area are US 2 and SR 203.
- The MON1 site is not served by sewer. The nearest sewer provider is the City of Monroe.







Polis Waterplant Andre Courts In State (20) Tele Maps Chaired XXII bested, FLU, Serves, op

Wade Edelbrock (MON1)

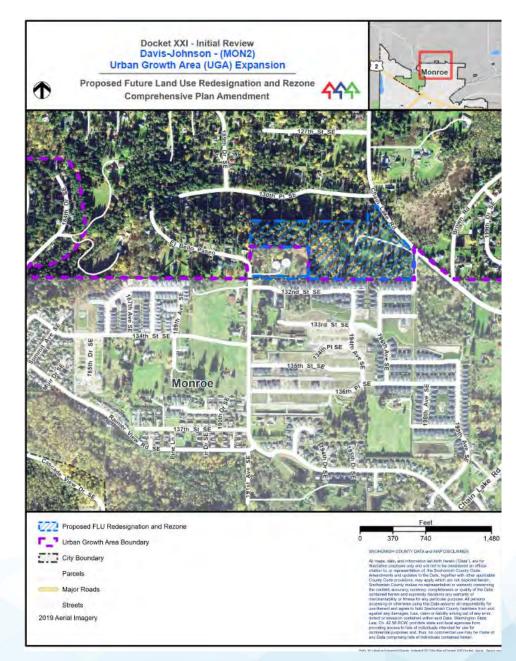
- MON1 is <u>inconsistent</u> with the GMA, MPPs and CPPs.
- MON1 has not demonstrated that urban transportation improvements are available or programmed to serve the proposal site as required by the GMA.
- There are no future plans to improve county roads surrounding the MON1 site. Brown and Chain Lake Roads are rural two-lane roads and were not designed to accommodate urban traffic that would be generated by the MON1 proposal.
- Only 33% of additional Monroe UGA population capacity has been used since 2015 and has not reached the CPP 50% threshold.
- Monroe is not a High-Capacity Transit Community and the proposal is not consistent with the Regional Growth Strategy to avoid adding capacity to areas not served by HCT.

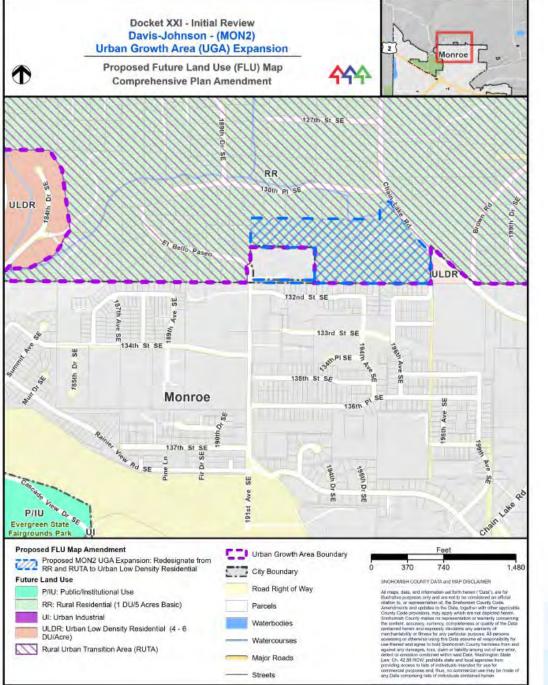




Davis-Johnson (MON2)

- Proposed Monroe UGA expansion.
- Add 22 acres to the north UGA boundary and redesignate to Urban Low Density Residential.
- Critical Areas on the MON2 site consist of a small area of mapped steep slopes and a seasonal stream.
- Primary access to MON2 site is provided by Chain Lake Road. Key state routes serving the proposal area are US 2 and SR 203.
- The MON2 site is not served by sewer. The nearest sewer provider is the City of Monroe.








Polic Washington Market Courts Indiana CHTML-March County SOTtended FUT Revenues

Davis-Johnson (MON2)

- MON2 is <u>inconsistent</u> with the GMA, MPPs and CPPs.
- MON2 has not demonstrated that urban transportation improvements are available or programmed to serve the proposal site as required by the GMA.
- There are no future plans to improve county roads surrounding the MON2 site. Chain Lake Road is a rural two-lane road and is not designed to accommodate urban traffic that would be generated by the MON2 proposal.
- Only 33% of additional Monroe UGA population capacity has been used since 2015 and has not reached the CPP 50% threshold.
- Monroe is not a High-Capacity Transit Community and the proposal is not consistent with the Regional Growth Strategy to avoid adding capacity to areas not served by HCT.

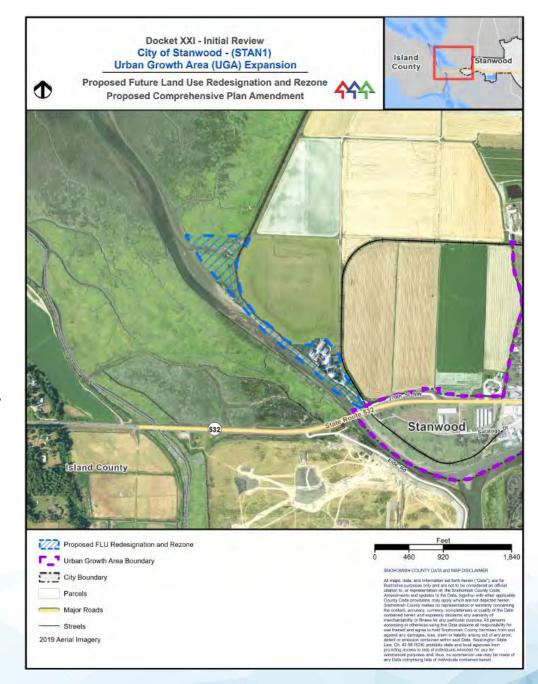


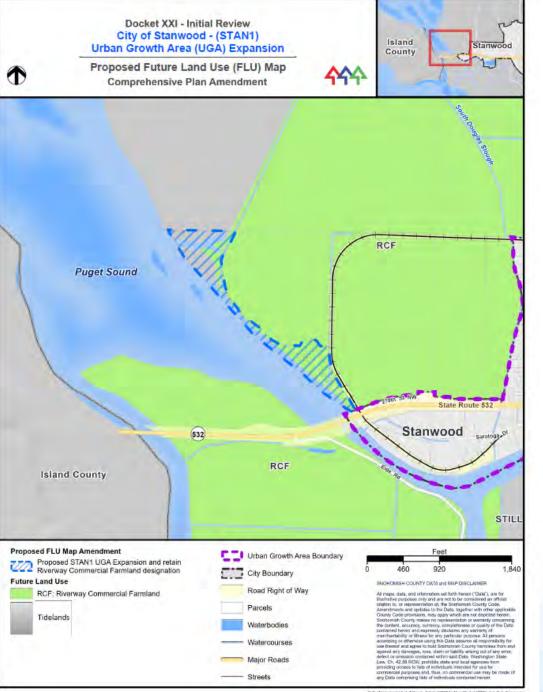


City of Stanwood (STAN1)

(The city has withdrawn its docket application)

- Proposed Stanwood UGA expansion to add a 15 acre city-owned future passive recreational site and three acres of private property.
- The STAN1 proposal would maintain the current Riverway Commercial Farmland designation.
- Critical Areas consist of the entire STAN1 site within the Stillaguamish River floodplain, within a shoreline of statewide significance, and containing a marine estuary wetland.
- SR 532 is the only access to the site.
- The STAN1 site is not served by sewer. The nearest sewer provider is the City of Stanwood.







City of Stanwood (STAN1)

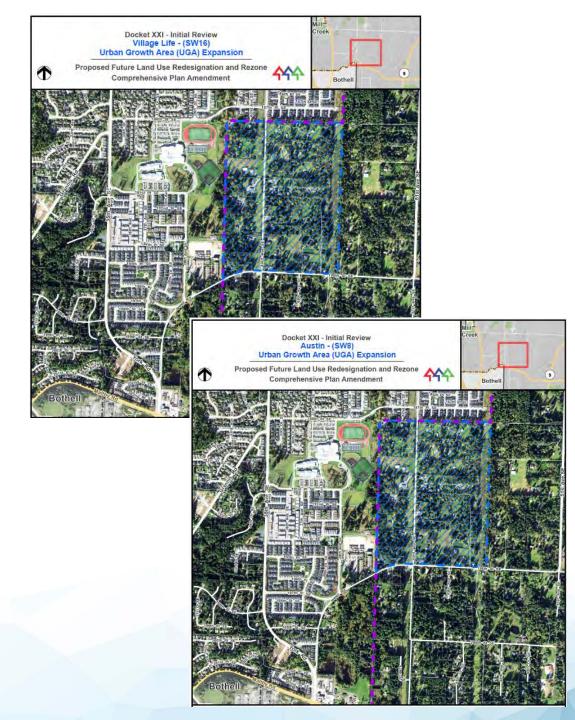
- STAN1 is <u>inconsistent</u> with the GMA.
- The proposal is not eligible, according to RCW 36.70A.110(8)(C), for a UGA expansion into the 100-year floodplain as the proposal site is not entirely owned by the City of Stanwood and not entirely for a public purpose.
- The city has purchased 15 of the 18 acres in the proposed UGA expansion area as permanent open space.
- The development rights have been extinguished on the 15 acres through a conservation easement granted to the county as required by the Conservation Futures program.
- The remaining 3 acres, which connect the city owned property to the UGA, are privately owned and have retained their development rights.

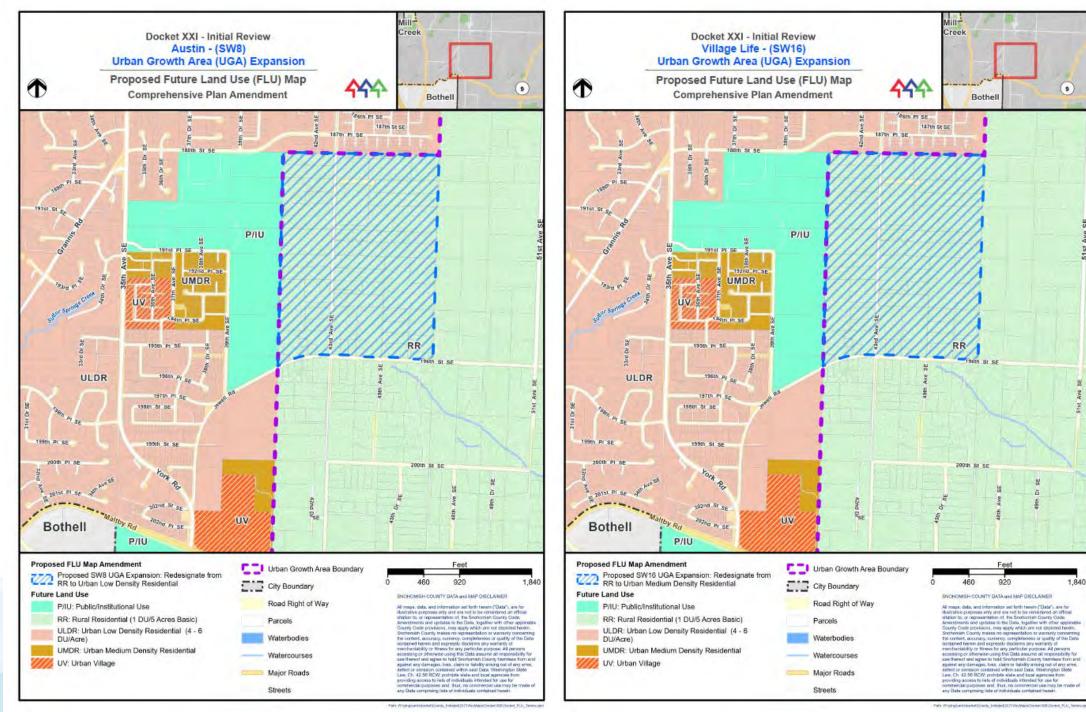




Charles Austin (SW8) Village Life (SW16)

- Proposed Southwest UGA expansion.
- Add 116 acres to the east UGA boundary and redesignate to:
 - Urban Low Density Residential (SW8)
 - Urban Medium Density Residential (SW16)
- Critical Areas on the site consist of a small unnamed seasonal stream which drains to a tributary of Little Bear Creek, a salmon habitat stream. The site is within the middle subbasin of Little Bear Creek.
- Primary access to the site is 43rd Ave. SE which is temporarily closed at 188th St. SE to thru traffic. Key roads serving the area include 35th Ave SE, 180th St. SE and SR 524/Maltby Road.
- The site is not served by sewer. The site is within the Alderwood Water and Wastewater District and would be eligible for sewer service if added to the UGA.





Charles Austin (SW8) Village Life (SW16)

- SW8/SW16 are inconsistent with the GMA, MPPs and CPPs.
- SW8/SW16 have not demonstrated that urban transportation improvements are available or programmed to serve the site as required by the GMA.
- Even with planned road improvements in the area, certain roadways will continue to be overcapacity including 35th Ave SE and SR 524.
- Adequate road facilities to serve this SWUGA expansion will not be available without additional state and county funded improvements beyond those already planned.
- The middle subbasin of Little Bear Creek has the highest ranked need of environmental protection. Development of the proposal site would adversely affect water quality and quantity in this subbasin and impact downstream salmon habitat.
- Only 26.7% of additional SWUGA population capacity has been used since 2015 and has not reached the CPP 50% threshold.

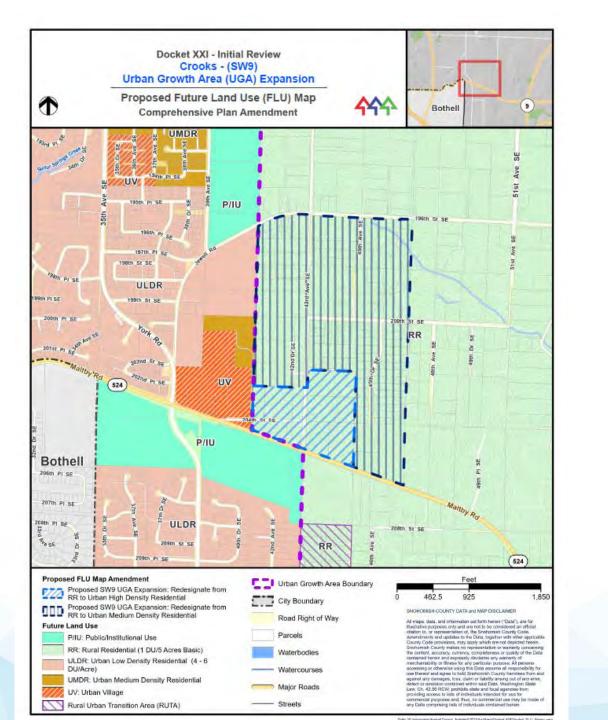




Norman Crooks (SW9)

- Proposed Southwest UGA expansion.
- Add 165 acres to the east UGA boundary and redesignate to Urban Medium Density Residential and Urban High Density Residential.
- Critical Areas consist of several streams that originate on the site and flow southeast into a tributary of Little Bear Creek, a salmon habitat stream. The site is within the middle subbasin of Little Bear Creek.
- Primary access to the site includes SR 524/Maltby Road, 196th St. SE and 43rd Ave SE.
 Roads serving the area include 35th Ave SE and 180th St SE.
- The site is not served by sewer. The site is within the Alderwood Water and Wastewater District and would be eligible for sewer service if added to the UGA.







Norman Crooks (SW9)

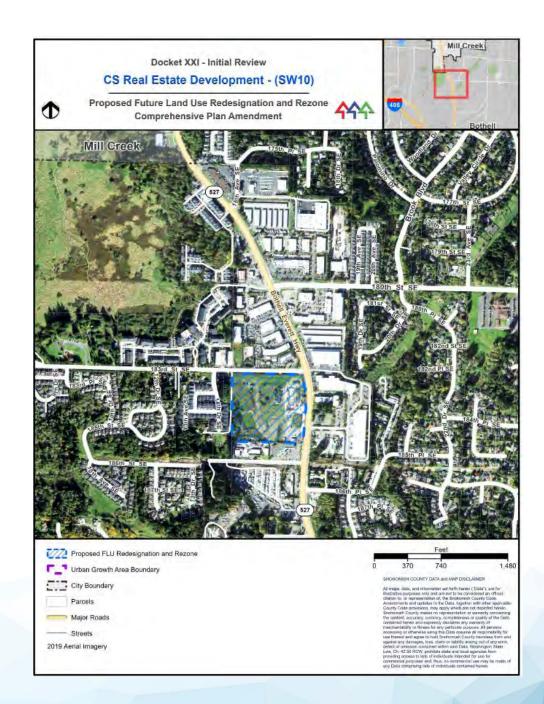
- SW9 is <u>inconsistent</u> with the GMA, MPPs and CPPs.
- SW9 has not demonstrated that urban transportation improvements are available or programmed to serve the proposal site as required by the GMA.
- Even with planned road improvements in the area, certain roadways will continue to be overcapacity including 35th Ave SE and SR 524.
- Adequate road facilities to serve this SWUGA expansion will not be available without additional state and county funded improvements beyond those already planned.
- The middle subbasin of Little Bear Creek has the highest ranked need of environmental protection. Development of the proposal site would adversely affect water quality and quantity in this subbasin and impact downstream salmon habitat.
- Only 26.7% of additional SWUGA population capacity has been used since 2015 and has not reached the CPP 50% threshold.

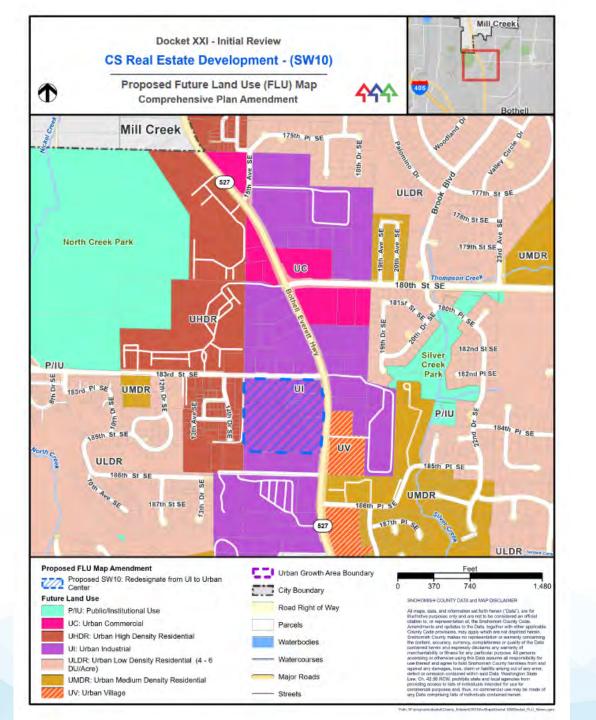




CS Real Estate Development (SW10)

- Proposed redesignation within the Southwest UGA of 14 acres from Urban Industrial to Urban Center.
- A private high school building is currently under construction and would be incorporated into any future urban center development.
- There are no critical areas on the site, which was historically a wrecking yard.
- The site is located in the southwest quadrant of Bothell-Everett Highway (SR 527) and 183rd St. SE.
- Community Transit's Swift Green Line provides bus rapid transit (BRT) service on SR 527 and a Swift stop is located 1,000 ft. north of the site.
- Future development on the site has access to sewer and water service provided by the Alderwood Water and Wastewater District.







CS Real Estate Development (SW10)

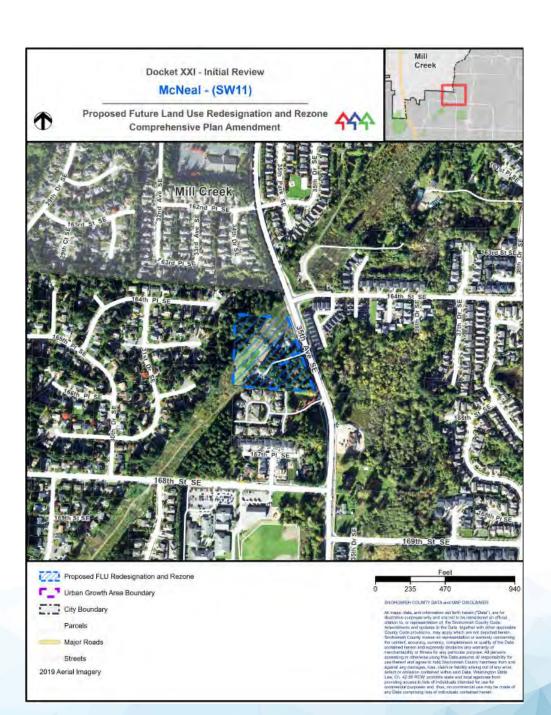
- SW10 proposal is <u>consistent</u> with the GMA, MPPs and CPPs.
- The SW10 proposal would allow for a higher density mix of residential and non-residential uses within the SWUGA in an area that is already characterized by urban growth.
- The proposal would provide more compact and efficient transit-oriented mixed used development which reduces demand on public facilities and services.
- The site is served by a BRT line which is part of the regional high capacity transportation system and the site is within one-quarter mile of a HCT stop.

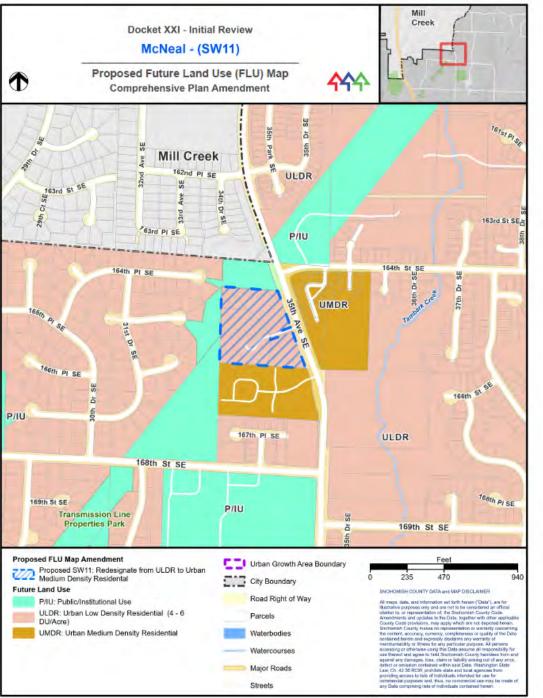




Todd McNeal (SW11)

- Proposed redesignation within the Southwest UGA of 5 acres from Urban Low Density Residential to Urban Medium Density Residential.
- The site is located on the west side of 35th Ave SE, 200 feet south of the City of Mill Creek.
- The proposal site contains four large lot residences and a mobile home, all on septic systems. A substantial portion of the site is within a powerline easement.
- There are no critical areas on the site.
- The site has direct access to 35th Ave SE. Community Transit provides bus service along this portion of 35th Ave.
- Future development on the site has access to sewer and water service provided by the Alderwood Water and Wastewater District.







Figh. Window, arbitrarial County Indiana 2021 Nathana Daniel XXI Daniel R 11 Spens one

Todd McNeal (SW11)

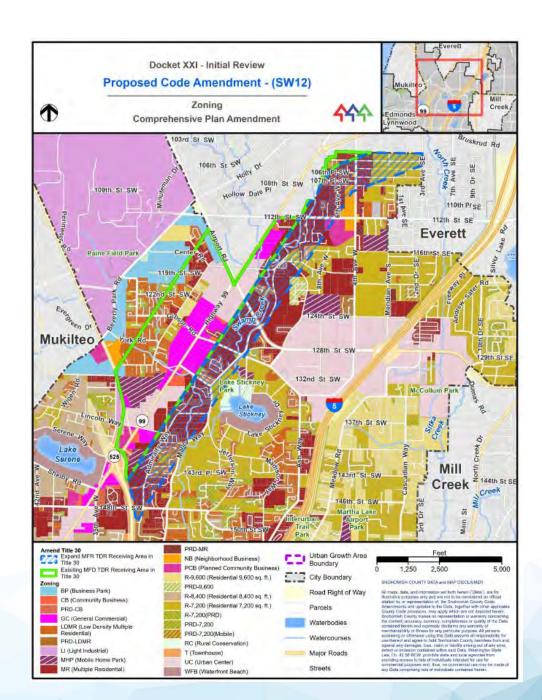
- The SW11 proposal is <u>inconsistent</u> with the GMA, MPPs and CPPs.
- SW11 has not demonstrated that urban transportation improvements are available or programmed to serve the proposal site as required by the GMA.
- Even with planned road improvements in the area, 35th Ave SE will continue to be at overcapacity.
- SW11 is inconsistent with policies in the MPPs as the proposal would increase demand on the local transportation system which cannot support an increase in urban residential densities.
- SW11 is inconsistent with policies in the CPPs as the proposal is located in an urban area where road capacity cannot adequately achieve concurrency for future development under the proposed residential densities.





Mietzner Land Company (SW12)

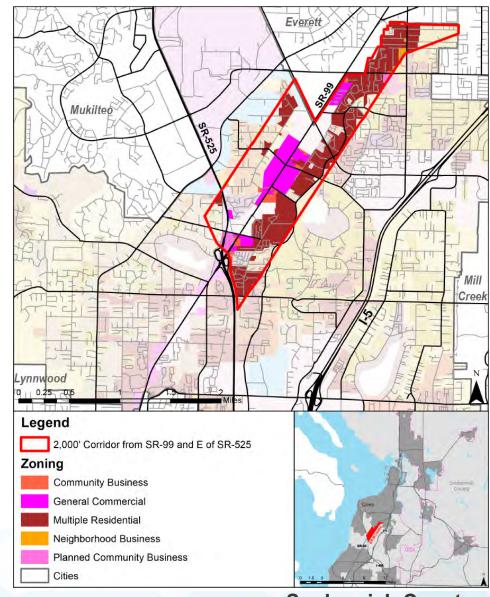
- Proposed amendment to Section 30.23.040 of Snohomish County Code to increase the maximum multi-family residential density from 22 dwelling units per acre up to 58 du/acre in eligible zones in a certain portion of the SWUGA.
- The proposed amendment would expand the area currently eligible for the increased multi-family residential density from 800 feet to 2,000 feet on the east side of the SR 99 right-of-way, north of SR 525 and south of the City of Everett.
- This increased multi-family residential development density can only be achieved by using transfer of development rights (TDR) credits.
- The proposed code amendment would add 497 acres to the area along the portion of SR 99 currently eligible for the increased multi-family residential density.



Mietzner Land Company (SW12)

Key PDS Evaluation Findings

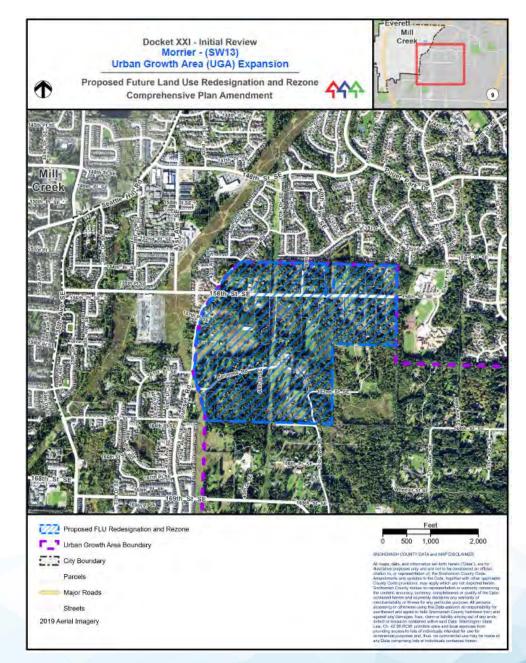
- SW12 proposal is consistent with the GMA, MPPs and CPPs.
- SW12 is supportive of GMA goals to encourage compact and efficient development in urban areas with adequate public facilities and services and that supports multimodal transportation systems.
- The SW12 proposal area connects directly to bus rapid transit service via SR 99 and 128th St SW and will be linked to the planned and funded extension of the region's light rail system in the I-5 corridor.
- The proposal is supportive of the goal of promoting the availability of affordable housing that can be built through economies of scale and more efficient use of land, utilities and transportation.
- The proposal would provide greater incentives for using the county's TDR program by creating a new TDR receiving area for using TDR credits to help protect designated county farm and forest lands.

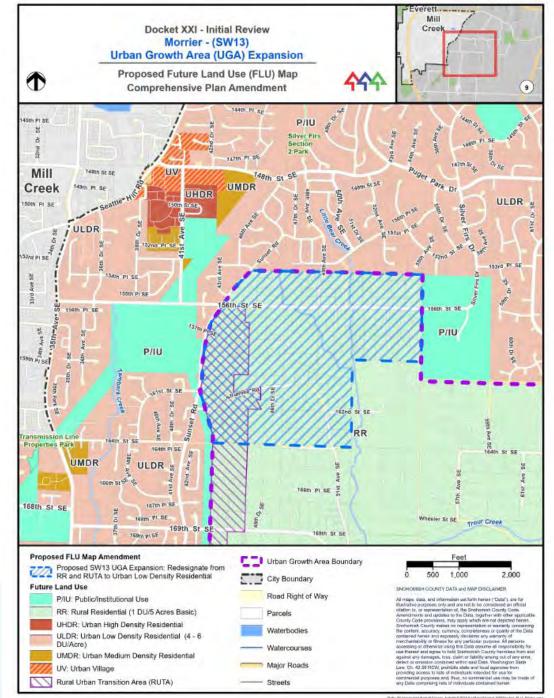


Snohomish County

Gerald Morrier (SW13)

- Proposed Southwest UGA expansion.
- Add 250 acres to the east UGA boundary and redesignate to Urban Low Density Residential
- Critical Areas on the site consist of the headwaters of Little Bear Creek, a salmon habitat stream, and associated wetlands. The site is within the upper subbasin of Little Bear Creek.
- Primary access to the site is by 156th St SE, Sunset Road, Strumme Road and 51st Ave SE. Key off-site county roads serving the site include 35th Ave SE, 164th St SE and 180th St. SE
- The west half of the site is within the Silver Lake Water and Sewer District and would be eligible for sewer service if added to the UGA. The east half of the site is an unclaimed service area for both sewer and water.







Gerald Morrier (SW13)

- SW13 is <u>inconsistent</u> with the GMA, MPPs and CPPs.
- SW13 has not demonstrated that urban transportation improvements are available or programmed to serve the proposal site as required by the GMA.
- Even with planned road improvements in the area, 35th Ave. SE will continue to be at overcapacity.
- The SW13 proposal has not demonstrated that sewer and water service is available or programmed to serve the entire SWUGA expansion site.
- The upper subbasin of Little Bear Creek is in need of high environmental protection due to generally intact aquatic habitat.
- Development of the site would adversely affect water quality and quantity in this subbasin and impact downstream salmon habitat.
- Only 26.7% of additional SWUGA population capacity has been used since 2015 and has not reached the CPP 50% threshold.

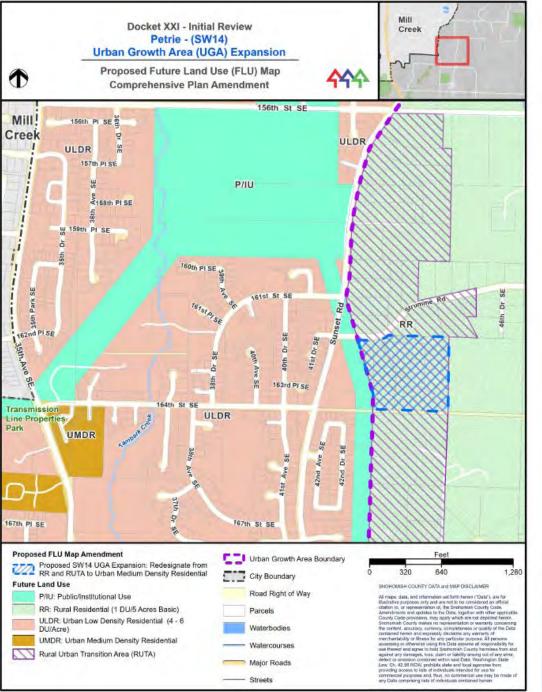




Janice Petrie (SW14)

- Proposed Southwest UGA expansion.
- Add 10.75 acres to the east UGA boundary and redesignate to Urban Medium Density Residential.
- No significant Critical Areas on the site which is within the Tambark Creek subbasin
 of the North Creek watershed.
- Primary access to the site is by Strumme Road which feeds into Sunset Road. Key off-site roads include 164th St SE, 35th Ave SE and 180th St SE.
- The site is within the Silver Lake Water and Sewer District and would be eligible for sewer service if added to the UGA.







Janice Petrie (SW14)

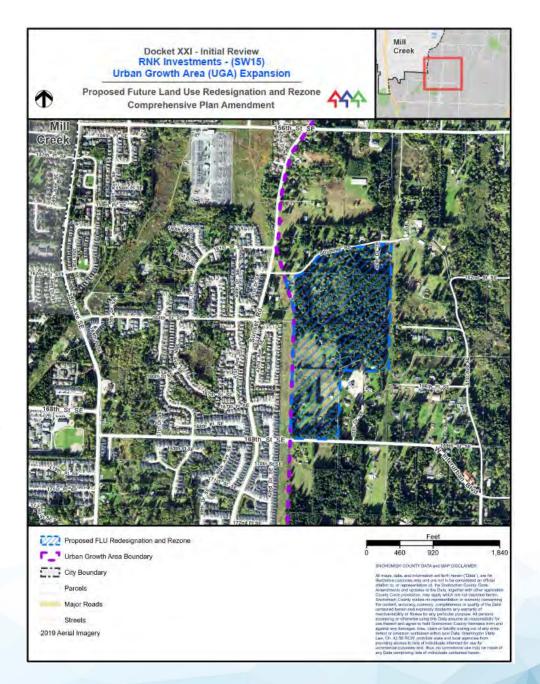
- SW14 proposal is <u>inconsistent</u> with the GMA, MPPs and CPPs.
- SW14 has not demonstrated that urban transportation improvements are available or programmed to serve the proposal site as required by the GMA.
- Even with planned road improvements in the area, 35th Ave. SE will continue to be at overcapacity.
- The SW14 proposal is inconsistent with the MPPs as it allows residential development at urban densities outside of the existing SWUGA without first evaluating opportunities to optimize residential development potential within existing urban areas
- Only 26.7% of additional SWUGA population capacity has been used since 2015 and has not reached the CPP 50% threshold.

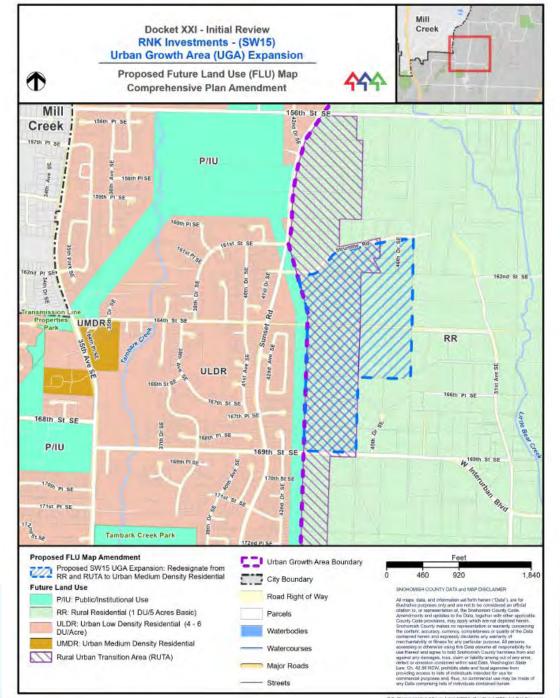




RNK Investments (SW15)

- Proposed Southwest UGA expansion.
- Add 64 acres to the east UGA boundary and redesignate to Urban Medium Density Residential
- Critical Areas consist of an unnamed stream flowing out of a small pond in the middle
 of the site and east into Little Bear Creek. The west half of the site is in the Tambark
 Creek subbasin of the North Creek watershed.
- Primary access is by Strumme Road on the north side of the site, 169th St SE on the south side of the site, and 164th St SE, an unopened right of way at this location, on the west side of the site.
- Key off-site roads serving the area include Sunset Road, 35th Ave SE, and 180th St SE.
- The north one-third of the site is within the Silver Lake Water and Sewer District and would be eligible for sewer service if added to the UGA. The remaining portion of the site is within an unclaimed service area for both sewer and water.







RNK Investments (SW15)

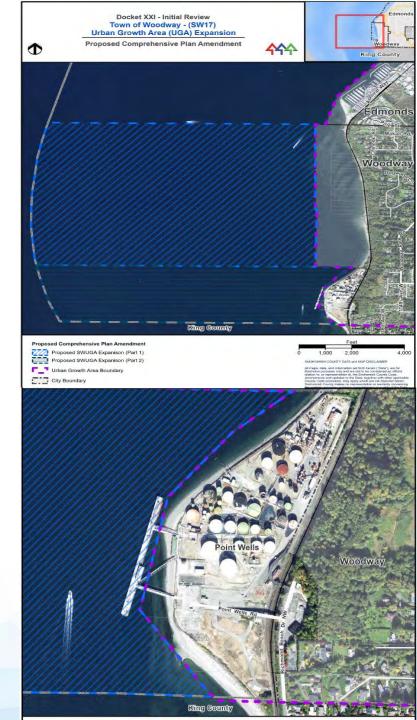
- SW15 is inconsistent with the GMA, MPPs and CPPs.
- SW15 has not demonstrated that urban transportation improvements are available or programmed to serve the proposal site as required by the GMA.
- Even with planned road improvements in the area, 35th Ave. SE will continue to be overcapacity.
- The SW15 proposal has not demonstrated that sewer and water service is available or programmed to serve the entire SWUGA expansion site.
- The upper subbasin of Little Bear Creek is in need of high environmental protection due to generally intact aquatic habitat.
- Development of the site would adversely affect water quality and quantity in this subbasin and impact downstream salmon habitat.
- Only 26.7% of additional SWUGA population capacity has been used since 2015 and has not reached the CPP 50% threshold.

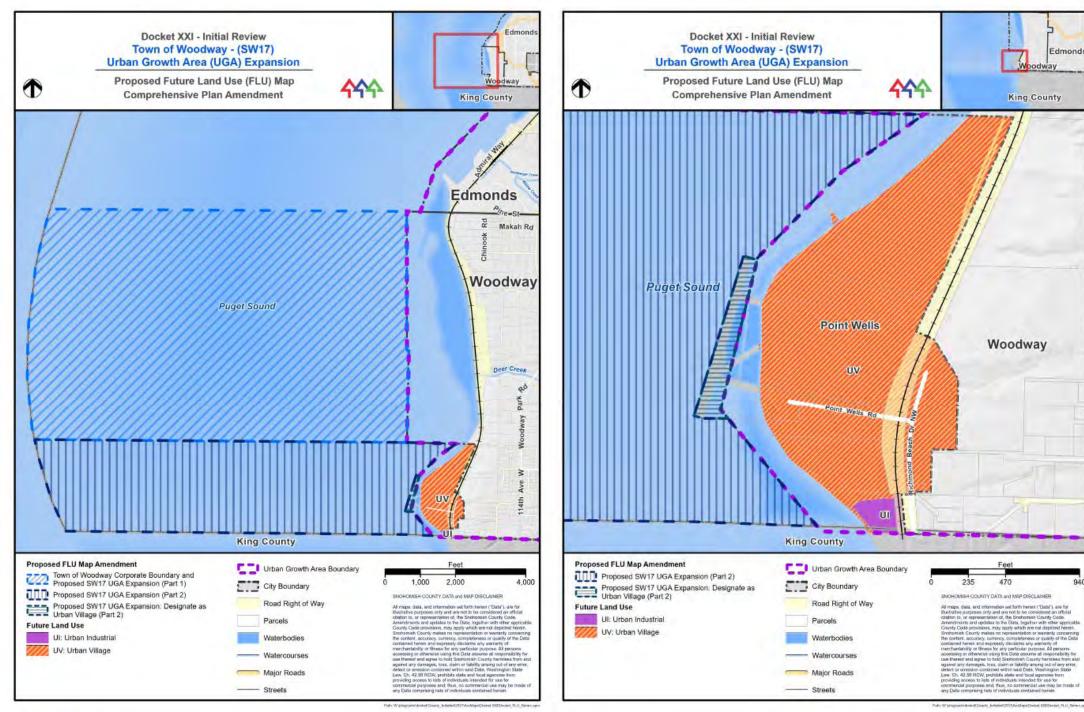




Town of Woodway (SW17)

- SW17 proposes to expand the western boundary of the Southwest UGA and Woodway's Municipal Urban Growth Area to:
 - Part 1 Add the Town of Woodway's remaining incorporated area which lies within Puget Sound (1,607 acres);
 - Part 2 Add the deep-water pier at Point Wells and redesignate as Urban Village (2.99 acres); and add the unincorporated portion of Puget Sound, west of the pier, to the county line with no FLU designation (641 acres);
- The Point Wells pier and the unincorporated marine waters west of the pier are located on stateowned aquatic land and are designated as Critical Areas.
- The county did not include the Point Wells pier in the SWUGA when it was first adopted in 1995 due to the pier and other unincorporated areas along the SWUGA shoreline being located on state-owned aquatic land.
- The deep-water was previously leased by the DNR to the former owner (Chevron) of the Point Wells property.





Town of Woodway (SW17)

- SW17 Part 1 proposal to add the remaining portion of the town into the SWUGA is consistent with the GMA requirement that a UGA shall include each city located in a county planning under the GMA.
- SW17 Part 2 proposal to expand the SWUGA into unincorporated aquatic lands in Puget Sound is <u>inconsistent</u> with the GMA requirement to avoid expanding a UGA into known Critical Areas over a large area.
- Part 2 is inconsistent with the MPP provision that counties should avoid adding unbuildable areas to a UGA that cannot accommodate the region's growth.





PDS Recommendations

Further Processing

- (SW10) CS Real Estate
- (SW12) Mietzner
- (SW17 Part 1) Town of Woodway

- These three proposals meet all applicable initial review criteria
- Place on Final Docket XXI
- Include in 2024 Plan Update Environmental Review
- Final action in conjunction with 2024
 Plan Update



PDS Recommendations

No Further Processing

(DR1) – Town of Darrington

(LS1) – City of Lake Stevens

(LS2) – City of Lake Stevens

(LS3) – City of Lake Stevens

(LS4 – City of Lake Stevens

(LS5) – Gustafson

(LS6) McLaren

(MALT1) – Vangemert

(MV1) – Natural 9 Holdings

(MV2) – Northpoint Dev.

(MON1) – Edelbrock

(MON2) – Davis/Johnson

(STAN1) – City of Stanwood

(SW8) – Austin

(SW9) – Crooks

(SW11) - McNeal

(SW13) - Morrier

(SW14) – Petrie

(SW15) – RNK Investments

(SW16) – Village Life

(SW17 Part 2) – Town of Woodway





Questions?



EXHIBIT # 3.2.3 **FILE** MOT 21-147

Snohomish County Council Planning and Community Development Committee Minutes

Nate Nehring, Committee Chair Megan Dunn, Committee Vice-Chair Committee Members: Stephanie Wright, Sam Low, Jared Mead

> Geoffrey Thomas, Chief of Staff Russell Wiita, Legislative Aide Debbie Eco. Clerk of the Council

Tuesday, May 4, 2021

10:30 AM

Remote Meeting via Zoom

RESPONSE TO COVID-19 STATE OF EMERGENCY

Snohomish County Council held its meeting remotely via Zoom. Governor Inslee's Emergency Proclamations can be accessed at the County Council's Home page - https://www.snohomishcountywa.gov/172/County-Council.

PRESENT:

Committee Chair Nehring
Committee Vice-Chair Dunn
Committee Member Wright
Committee Member Mead
Committee Member Low
Geoffrey Thomas, Chief of Staff
Heidi Beazizo, Sr. Legislative Analyst
Terri Strandberg, Planning & Development Services
David Killingstad, Planning & Development Services
Debbie Eco, Clerk of the Council
*See names listed below of people providing public comment

CALL TO ORDER:

Committee Chair Nehring called the meeting to order at 10:30 a.m. and provided Zoom/remote meeting instructions for those wishing to provide public comment.

ROLL CALL:

The clerk called the roll and stated that four members were present.

[Clerk Note: After roll call was taken Committee Vice-Chair Dunn entered the meeting at 10:31 a.m.]

PUBLIC COMMENT:

The following people provided public comment:

William Lider, resident of city of Lynnwood, provided comment related to Ord. No. 21-025. Marjie Fields, resident of city of Edmonds, provided comment related to Ord. No. 21-025. Brian Copple, resident of Fire District 5, provided comment related to Mot. No. 21-153. David Toyer, resident of city of Lake Stevens, provided comment related to Mot. No. 21-147.

ACTION ITEMS:

Motion 21-153, calling for a special election relating to an increase in the number of commissioners on the Board of Fire Commissioners of Snohomish County Fire Protection District No. 5

Heidi Beazizo, Sr. Legislative Analyst, provided a staff report. She stated there are no fiscal impacts to the county and that the Council must take action before May 14th in order to meet the deadline for the August 3, 2021, primary.

Responding to Committee Vice-Chair Dunn, Ms. Beazizo, confirmed that a public hearing is not necessary.

ACTION: Move to Consent Agenda, General Legislative Session, May 5, 2021, for consideration.

2. Ordinance 21-026, an interlocal agreement with Pacific Northwest <u>2021-0198</u>
Economic Region for maritime focused supply chain workshops

Geoffrey Thomas, Chief of Staff, provided a staff report and stated this has been recommended by the Executive.

ACTION: Move to Administrative Matters, General Legislative Session May 12, 2021, to set time and date for a public hearing.

3. Ordinance 21-025, relating to regulation of stormwater; amending Chapters 7.53, 7.54, 30.63a, 30.63b and subtitle 30.91 of the Snohomish County Code (SCC) in response to the County's 2019 NPDES Phase I Permit

2021-0182

Geoffrey Thomas, Chief of Staff, provided an introduction.

Terri Strandberg, Planning & Development Services, provided a PowerPoint presentation and briefed the Council on the National Pollution Discharge Elimination System (NPDES) 2019-2024 Phase 1 Permit.

Ms. Strandberg responded to questions from Committee Vice-Chair Dunn related to bioretention ponds, fencing requirements, allowed pesticides and fertilizers, timelines, and final review. Ms. Strandberg said she would gather more information for her about bioretention ponds regarding active areas.

ACTION: Move to Administrative Matters, General Legislative Session May 12, 2021, to set time and date for a public hearing.

4. Motion 21-147, approving the Final List of Amendments to the GMA Comprehensive Plan (GMACP) And GMA Development Regulations for Docket XXI

2021-0067

Geoffrey Thomas, Chief of Staff, provided a staff report. He clarified that this motion is a preliminary review by Planning and Development Services (PDS) staff and a presentation of different docket proposals, not asking for action at this time. He explained the request will be to hold the motion in Planning Committee and bring back for discussion later in the year and schedule a hearing in January of 2022.

David Killingstad, PDS, provided a PowerPoint presentation and spoke about the Comprehensive Plan Amendment process. He spoke about docket cycles and timelines.

Due to time constraints, Committee continued the remainder of this presentation to the next Planning Committee. PDS staff will begin at the next presentation summarizing the docket proposals.

ACTION: No Action - Continued to May 18, 2021, Planning Committee for continued discussion.

DISCUSSION ITEM:

1. Council Initiated Comprehensive Plan Amendment/Urban Tree

Canopy - Vice-Chair Dunn

2021-0244

Geoffrey Thomas, Chief of Staff, provided an introduction.

David Killingstad, PDS, explained this would be a Council initiated proposal. He spoke about timing and deadlines for proposals to be submitted to stay on schedule for a January 2022 public hearing.

Committee Vice-Chair Dunn spoke to her proposal and expressed her support.

Brief discussion ensued between committee members and Mr. Killingstad.

[Committee Member Wright left the meeting at 11:30 a.m.]

Committee Chair Nehring asked Mr. Thomas to send the Tree Canopy Proposal to committee members. This item will be kept on as a discussion item and Committee Vice-Chair Dunn suggested scheduling it back on the agenda in approximately a month.

Meeting adjourned at 11:31 a.m.

| \sim R I | AICII | COUNTY | COLINICII |
|--------------|-------------|--|-----------|
| ▼ IVI | /11 🛇 🛏 | <i>(()) () () ()</i> | |
| | | | |

EXHIBIT # 3.2.3A

FILE ____MOT 21-147

EXHIBIT 3.2.1A

Planning and Community Development Committee 05/04/21 Meeting Video and Minutes

EXHIBIT # 3.2.4 **FILE** MOT 21-147



Snohomish County Council Planning and Community Development Committee Meeting Minutes

Nate Nehring, Committee Chair Megan Dunn, Committee Vice-Chair Committee Members: Stephanie Wright, Sam Low, Jared Mead

> Ryan Countryman, Senior Legislative Analyst Russell Wiita, Legislative Aide Debbie Eco. Clerk of the Council

Tuesday, May 18, 2021

10:30 AM

Remote via Zoom Meeting

RESPONSE TO COVID-19 STATE OF EMERGENCY

Snohomish County Council held its meeting remotely via Zoom. Governor Inslee's Emergency Proclamations can be accessed at the County Council's Home page - https://www.snohomishcountywa.gov/172/County-Council.

PRESENT:

Committee Chair Nehring
Committee Vice-Chair Dunn
Committee Member Wright
Committee Member Mead
Committee Member Low
Geoffrey Thomas, Chief of Staff
Steve Skorney, Planning & Development Services
David Killingstad, Planning & Development Services
Debbie Eco, Clerk of the Council
*See names listed below of people providing public comment

CALL TO ORDER:

Committee Chair Nehring called the meeting to order at 10:30 a.m. and provided Zoom/remote meeting instructions for those wishing to provide public comment.

ROLL CALL:

The clerk called the roll and stated that all five committee members were present.

PUBLIC COMMENT:

There were no persons present wishing to provide public comment.

ACTION ITEMS:

 Motion 21-183, authorizing the County Executive to execute an Interlocal Agreement with the Town of Darrington concerning provision of Fire Investigation Services 2021-0264

Geoffrey Thomas, Chief of Staff, provided a staff report. He stated that the duration of the agreement is to expire on December 31, 2023, and the Planning & Development Services Director has the authority to extend the contract for no more than a total of 10 years.

ACTION: Move to Consent Agenda, General Legislative Session May 26th for consideration.

2. Motion 21-185, authorizing the County Executive to execute an Interlocal Agreement between the Town of Darrington and Snohomish County for Snohomish County to provide Building, Construction, Fire Plan Review and Code Inspection Services

2021-0267

Geoffrey Thomas, Chief of Staff, provided a brief staff report. He stated it is similar to the previous agreement just described *[in Motion 21-183]*. He said the expiration date is December 31, 2023, and the Planning & Development Services Director has the authority to extend the contract for no more than a total of 10 years.

ACTION: Move to Consent Agenda, General Legislative Session May 26th for consideration.

DISCUSSION ITEM:

 Motion 21-147, approving the Final List of Amendments to the GMA Comprehensive Plan (GMACP) And GMA Development Regulations for Docket XXI **2021-0067**

Steve Skorney, Planning & Development Services (PDS), provided a PowerPoint Presentation. [Continuing from the May 4th Planning Committee, Mr. Skorney began the presentation on page 6]

Mr. Skorney began with reminding the Council that PDS requests that Council hold the docket applications until December to wait for the Buildable Lands Report (BLR), Countywide Planning Policy (CPP), and Snohomish County Tomorrow's (SCT) recommended growth targets be completed. He said PDS will then reevaluate applications based on updated information. He also said that PDS will re-brief Council in December and recommends a public hearing in

January (of 2022). Mr. Skorney also alerted Council that the BLR schedule has shifted one month to accommodate comments on the draft BLR from cities and the County, which moves the Council's decision from June to July (of 2022).

Mr. Skorney continued his presentation and discussed each of the 24 proposals.

Responding to Committee Vice-Chair Dunn, Mr. Skorney recapped the timeline for the Docket hearing, Buildable Lands Report, and Growth Targets.

Meeting adjourned at 11:36 a.m.

| SNOH | SNOHOMISH COUNTY COUNCIL | | |
|-------|--------------------------|--|--|
| EXHIB | 3.2.4A | | |
| FILE_ | MOT 21-147 | | |

EXHIBIT 3.2.4A

Planning and Community Development Committee 05/18/21 Meeting Video and Minutes

EXHIBIT # _____3.2.5

FILE MOT 21-147

Snohomish County Docket XXI Motion 21-147 Approving Final List PDS Briefing

Snohomish County Council Planning Committee

December 7, 2021



Snohomish County Initial Docket XXI Process

PDS completes Docket XXI initial evaluations by end of 1st quarter 2021

PDS briefs County Council on Docket XXI recommendations – May 2021

PDS re-reviews docket proposals based on Initial 2044 Growth Targets/BLR - Fall 2021

PDS briefs County Council on updated Docket XXI recommendations – Dec. 7, 2021

County Council asked to hold a January 2022 public hearing and by motion set the Final Docket XXI for further review as part of the 2024 Plan Update

Snohomish

Snohomish County Initial Docket XXI Re-evaluation

PDS re-evaluated the Docket XXI proposals based on:

- 2044 Initial Population and Employment Growth Targets recommended by the SCT Steering Committee (12/2/21).
- Adopted 2021 Buildable Lands Report (9/8/21).
- Additional policy considerations in the re-adopted Countywide Planning Policies (10/22/21).



Snohomish County Initial Docket XXI Re-evaluation

- 2044 Initial Growth Targets were applied to the UGAs relative to the 2021 BLR capacity estimates - population and employment UGA capacity surpluses and shortfalls were identified.
- UGA population capacity shortfalls were identified in High Capacity Transit (HCT) communities where the majority of UGA population expansion docket proposals are located – Marysville UGA, Bothell MUGA and Mill Creek MUGA.
- UGA employment expansion docket proposals only to the Marysville UGA (HCT community) and the Lake Stevens UGA (non-HCT community).
- In most cases, the new growth target and BLR information did not affect PDS's recommendations on proposals that were inconsistent with other applicable policies and provisions not related to UGA capacity issues.



Snohomish County Docket XXI

<u>Twenty-four</u> docket proposals to amend the county's GMA comprehensive plan and implementing zoning and regulations

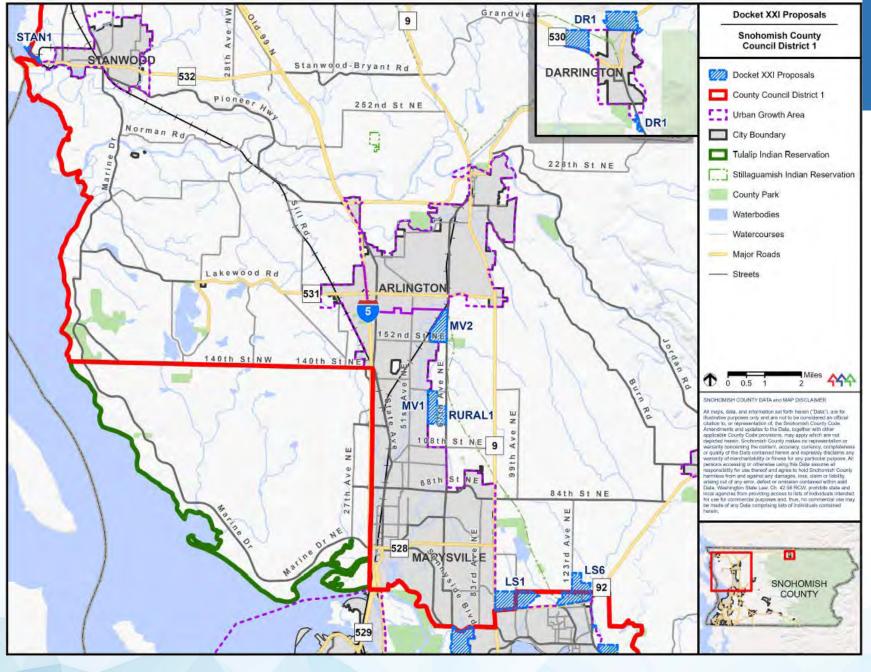
Twenty UGA expansions

Two Urban infills

One development code amendment

<u>One</u> major policy deletion/increase rural population capacity





District 1 Docket XXI Proposals

DR1 – Town of Darrington

LS1 – City of Lake Stevens

LS6 – McLaren

MV1 – Natural 9 Holdings

MV2 – Northpoint Dev.

RURAL1 – Van Dam Farms

STAN1 – City of

Stanwood (withdrawn)

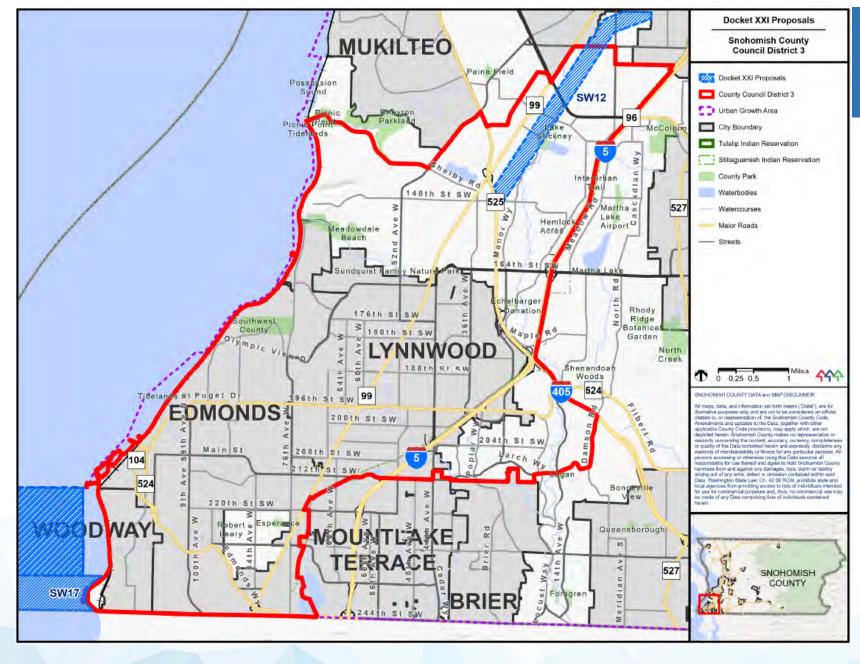


Docket XXI Proposals Snohomish County Council District 2 Docket XXI Proposals County Council District 2 108th St NE 9 Urban Growth Area City Boundary Tulalip Indian Reservation 84th St NE County Park Waterbodies Watercourses MARYSVILE E Major Roads - Streets STEVENS 0 0.5 1 SNOHOMISH COUNTY DATA and MAP DISCLAIMER All maps, data, and information set forth herein ("Data"), are for illustrative purposes only and are not to be considered an official tation to, or representation of, the Snohomish County Code. nendments and updates to the Data, together with other applicable County Code provisions, may apply which are not depicted herein. Snohomish County makes no representation or warranty concerning the content, accuracy, currency, completened or quality of the Data contained herein and expressly disclaims any warranty of merchantability or fitness for any particular purpose. All 60th St SE sponsibility for use thereof and agree to hold Snobmish County immess from and against any damages, loss, claim or liability local agencies from providing access to lists of individuals intende SNOHOMISH Marsh R MUKILTEO SNOHOMISH COUNTY

District 2 Docket XXI Proposals

LS3 – City of Lake Stevens SW12 – Mietzner



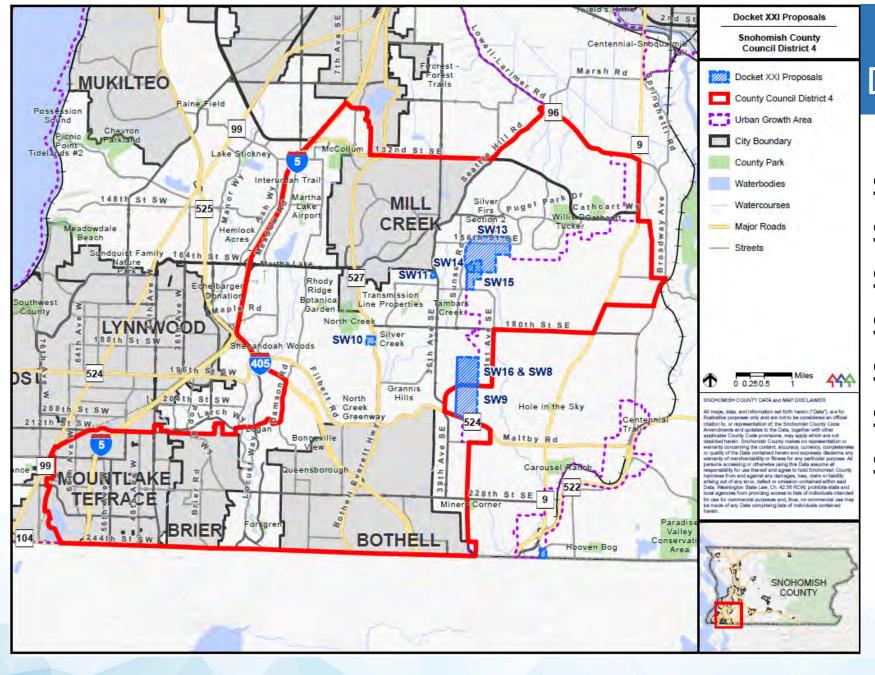


District 3 Docket XXI Proposals

SW12 – Mietzner

SW17 – Town of Woodway





District 4 Docket XXI Proposals

SW8 - Austin

SW10 - CS Real Estate

SW11 – McNeal

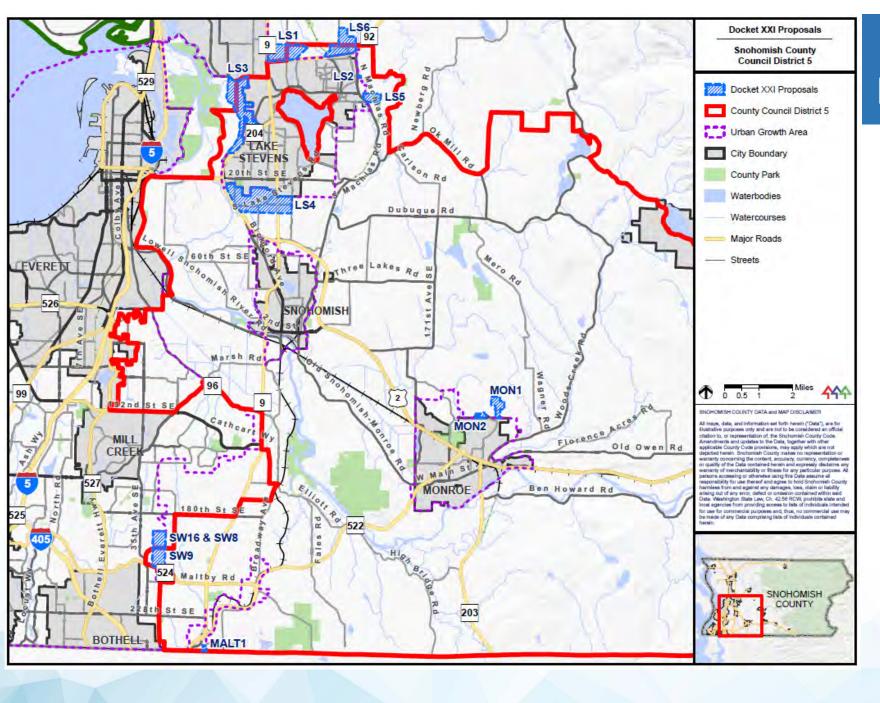
SW13 – Morrier

SW14 - Petrie

SW15 – RNK Investments

SW16 – Village Life





District 5 Docket XXI Proposals

LS1 – City of Lake Stevens

LS2 -City of Lake Stevens

LS3 – City of Lake Stevens

LS4 – City of Lake Stevens

LS5 – Gustafson

LS6 – McLaren

MALT1 – Vangemert

MON1 – Edelbrock

MON2 – Davis/Johnson

SW9 - Crooks



PDS Recommendations (3/31/21)

Place on Final Docket XXI

- (SW10) CS Real Estate
 - Urban Industrial to Urban Center
- (SW12) Mietzner
 - Code change to add higher density MFR area on SR 99
- (SW17 Part 1) Town of Woodway
 - Add remaining portion of town located within Puget Sound to SWUGA

- SW10 would encourage compact mixed-use development served by high-capacity transit.
- SW12 would expand affordable housing supply near HCT and the Paine Field Manufacturing Center. Adds new TDR receiving areas.
- SW17 Part 1 is a technical correction consistent with the requirement that a UGA shall include each city located in a county planning under the GMA.



Added PDS Recommendations (12/2/21)

Place on Final Docket XXI

- (LS2) City of Lake Stevens
 - Expand UGA to add 3.4 ac. as Urban Industrial
- (SW11) McNeal
 - Infill 5 ac. Urban Low Density to Urban
 Medium Density Residential
- (SW14) Petrie
 - Expand SWUGA to add 10.75 ac. as Urban
 Medium Density Residential

- LS2 estimated increased employment capacity of 20 would not exceed employment shortfall of 65 within unincorporated UGA.
- LS2 may not significantly contribute to overcapacity conditions on SR 92, merits further traffic analysis.
- SW11 may not significantly contribute to overcapacity conditions on 35th Ave. SE, merits further traffic analysis.
- SW14 may not significantly contribute to overcapacity conditions on 35th Ave. SE, merits further traffic analysis.
- SW14, unlike all other SWUGA expansions, is outside of the Little Bear Creek drainage basin which needs a high level of resource protection.



PDS Recommendations

No Further Processing

(DR1) – Town of Darrington

(LS1) – City of Lake Stevens

(LS3) – City of Lake Stevens

(LS4 – City of Lake Stevens

(LS5) – Gustafson

(LS6) McLaren

(MALT1) – Vangemert

(MV1) – Natural 9 Holdings

(MV2) – Northpoint Dev.

(MON1) – Edelbrock

(MON2) – Davis/Johnson

(STAN1) – City of Stanwood (withdrawn)

(SW8) – Austin

(SW9) – Crooks

(SW13) – Morrier

(SW15) – RNK Investments

(SW16) – Village Life

(SW17 Part 2) – Town of Woodway



Key PDS Findings for Not Further Processing

- Inconsistencies with one or more policies and requirements in the GMA, MPPs and/or CPPs.
- Not demonstrated that urban transportation improvements are available or programmed to serve the proposal site as required by the GMA.
- Certain UGA expansion proposals not in High-Capacity Transit Communities, inconsistent with the Regional Growth Strategy to avoid adding capacity to areas not served by HCT.
- Certain UGA expansion proposals either add to UGA capacity surpluses or exceed UGA capacity shortfalls.
- SWUGA expansion proposals impact the Little Bear Creek drainage basin.
- Marysville area proposals would delete rural objective and policy, result in increased rural densities inconsistent with Regional Growth Strategy.



Questions?



EXHIBIT # 3.2.6

FILE MOT 21-147

Snohomish County Council Planning and Community Development Committee Meeting Minutes

Nate Nehring, Committee Chair Megan Dunn, Committee Vice-Chair Committee Members: Stephanie Wright, Sam Low, Jared Mead

> Ryan Countryman, Senior Legislative Analyst Russell Wiita, Legislative Aide Debbie Eco. Clerk of the Council

Tuesday, December 7, 2021

10:30 AM

Remote Meeting via Zoom

PRESENT:

Committee Chair Nehring
Committee Vice-Chair Dunn
Committee Member Wright
Committee Member Low
Committee Member Mead
Ryan Countryman, Council Staff
Steve Skorney, Planning & Development Services
Frank Slusser, Planning & Development Services
Elena Lao, Asst. Clerk of the Council

CALL TO ORDER / ROLL CALL:

Committee Chair Nehring called the meeting to order at 10:30 a.m. and provided instructions for those wishing to provide public comment for both in-person and remote via Zoom.

The clerk called the roll and stated that all five members were present.

PUBLIC COMMENT:

There were no persons present wishing to provide public comment.

ACTION ITEMS:

1. Motion 21-348, authorizing the Snohomish County Executive to sign a contract with the city of Arlington Police Department for security at the county's mass vaccination site at the Arlington Airport

2021-0577

Ryan Countryman, Senior Legislative Analyst, provided a staff report and responded to questions from Councilmember Low relating to billing, contract duration, and potential extensions. He would follow up with Department of Emergency Management for additional information regarding the contract and cost estimation through 2024.

ACTION: Move to Regular Agenda, General Legislative Session on December 15, 2021, for consideration.

2. Motion 21-421, appointing Rosanna Brown to Snohomish County Planning Commission.

Ryan Countryman, Senior Legislative Analyst, provided a staff report and noted that Ms. Brown was nominated by Councilmember Low.

Councilmember Low spoke in support of the nomination.

ACTION: Move to Administrative Matters, General Legislative Session on December 15, 2021, to set time and date for a public hearing.

3. Motion 21-147, approving the Final List of Amendments to the GMA Comprehensive Plan (GMACP) And GMA Development Regulations for Docket XXI

2021-0067

Ryan Countryman, Senior Legislative Analyst, provided brief comments.

Steve Skorney, Planning and Development Services (PDS), provided a comprehensive PowerPoint presentation with updates on the review process and the final list of recommended proposals to be placed on Docket XXI.

Discussion ensued as Mr. Skorney responded to questions relating to PDS' recommendations.

ACTION: Move to Administrative Mattters, General Legislative Session on December 15, 2021, to set time and date for a public hearing.

DISCUSSION ITEM:

1. 2024 Update - Process for adding Council-Initiated Amendments

2021-1028

Frank Slusser, Planning & Development Services

Frank Slusser, Planning and Development Services (PDS), provided a PowerPoint presentation on the 2024 Comprehensive Plan Update and the process for adding Council-initiated amendments.

Brief discussion ensued as Mr. Slusser responded to questions relating to the policy review for urban tree canopy and broadband access, as well as Council-initiated amendments that may also be citizen-driven.

Mr. Slusser requested that a follow-up presentation be made to the Committee in January or February 2022.

Meeting adjourned at 11:12 a.m.

| SNOHOMISH | COUNTY | COUNCIL |
|------------------|--------|---------|
| | | |

EXHIBIT # 3.2.6A

FILE MOT 21-147

EXHIBIT 3.2.6A

Planning and Community Development Committee 12/07/21 Meeting

Video and Minutes

EXHIBIT # ___3.3.1

SNOHOMISH COUNTY COUNCIL SNOHOMISH COUNTY, WASHINGTON

FILE MOT 21-147

NOTICE OF PUBLIC HEARING

MOTION 21-147 SETTING THE FINAL DOCKET (XXI) OF NON-COUNTY-INITIATED AMENDMENTS TOTHE SNOHOMISH COUNTY COMPREHENSIVE PLAN AND DEVELOPMENT REGULATIONS FOR COUNTY COUNCIL CONSIDERATION IN 2022

WEDNESDAY, January 19, 2022 @ 10:30 a.m. and continuing thereafter as necessary in the Henry M. Jackson Board Room located on the 8th Floor of the Robert J. Drewel Building 3000 Rockefeller, Everett, Washington

NOTE: Due to current COVID-19 restrictions, Snohomish County Council is currently holding its public meetings remote only and will hold in-person meetings in conjunction with a remote platform when restrictions and conditions change. Please check the Council webpage 24 hours prior to the scheduled hearing time for the most up-to-date information

https://www.snohomishcountywa.gov/2288/Meetings-Webcasts or contact the Council Clerk at 425-388-3494 or at contact.council@snoco.org

Zoom Webinar Information:

Join online at https://zoom.us/j/94846850772
or by telephone call to 1-253-215-8782 or 1-301-715-8592
Meeting ID: 948 4685 0772

NOTICE IS HEREBY GIVEN, that the Snohomish County Council will hold a Public Hearing on the date and time indicated above to consider Proposed Motion No. 21-147. This motion will determine which, if any, of twenty-four requests to amend the General Policy Plan (GPP) of the Snohomish County Comprehensive Plan and implementing development regulations received by the county will be advanced for further processing and then brought back to the County Council for final consideration in 2024. This list of non-county-initiated proposals is known as Docket XXI.

You are encouraged to contact the Council office at 425-388-3494, e-mail contact.council@snoco.org, or visit the council website at: http://www.snohomishcountywa.gov/2134/Council-Hearings-Calendar for more information.

DESCRIPTION OF THE DOCKET XXI PROPOSALS

The county has received the following proposals to amend the comprehensive plan and/or development regulations.

| APPLICANT | ACRES/LOCATION | URBAN GROWTH AREA EXPANSION | EXISTING GPP MAP | PROPOSED GPP MAP | EXISTING ZONE | PROPOSED ZONE |
|----------------------------------|--|--------------------------------------|--|---|---|--|
| Town of Darrington (DR1) | Remove 262 acres from the northwest Darrington UGA. Add 265 acres to the northeast Darrington UGA, Add 19 acres to the southeast Darrington UGA | Yes | Urban Low Density Residential-3, Urban Industrial, Public/ Institutional Use, Rural Residential Diversification, Commercial Forest, Rural Industrial, Low Density Rural Residential, Rural Residential-10 Resource Transition | Urban Low Density Residential-3, Urban Industrial, Public/ Institutional Use, Rural Residential Diversification, Commercial Forest, Rural Industrial | Heavy Industrial, R-12.500, Forestry, Rural Diversification, Rural Industrial | Heavy Industrial, R- 12.500, Forestry, Rural Diversification, Rural Industrial |
| City of Lake Stevens (LS1) | Add 296 acres to the Lake Stevens UGA north of SR 92 and east of SR 9 | Yes | Rural Residential | Urban Industrial | Rural-5 Acre | Light Industrial |
| City of Lake Stevens (LS2) | Add 3.42 acres to the east of Lake Stevens UGA, at Machias Road and 28 th St NE | Yes | Rural Residential | Urban Industrial | Rural-5 Acre | Heavy Industrial |
| City of Lake Stevens (LS3) | Add 516 acres west of Lake Stevens UGA and east of Sunnyside Rd. | Yes | Rural Residential | Urban Low Density Residential | Rural-5 Acre, PRD-7,200 | R-7,200, PRD-7,200 |
| City of Lake Stevens (LS4) | Add 683 acres south of Lake Stevens UGA, north of 36 th St, west of 103 rd Ave. | Yes | Rural Residential | Urban Low Density Residential; Urban Commercial | Rural-5 Acre; Rural Business | R-7,200, General Commercial |
| Glenn Gustafson (LS5) | Add 81 acres to the Lake Stevens UGA east of Machias Rd, south of 20 th St. | Yes | Rural Residential | Urban Industrial, Urban Medium Density Residential, Public/Institutional Use | Rural-5 Acre | Light Industrial, R-7,200 |

| APPLICANT | ACRES/LOCATION | URBAN GROWTH AREA EXPANSION | EXISTING GPP MAP | PROPOSED GPP MAP | EXISTING ZONE | PROPOSED ZONE |
|--|---|--------------------------------------|--|--|--------------------------|---|
| Taylor McLaren (LS6) | Add 287 acres to the Lake Stevens UGA north of SR 92 near intersection with Machias Rd. | Yes | Rural Residential, Rural Residential-5 | Urban Medium Density Residential, Urban Commercial | Rural-5 Acre | Low Density Multiple Residential, Community Business |
| John Vangemert (MALT1) | Add 11.75 acres to the Maltby UGA south of 240 th St, east of Snohomish Woodinville Road | Yes | Rural Residential | Urban Industrial | Rural-5 Acre | Light Industrial |
| Natural 9 Holdings (MV1) | Add 141 acres east of the Marysville UGA and south of 132 nd St. | Yes | Rural Residential-10 | Urban Medium Density Residential Repeal GPP Objective LU 6.D and LU Policy 6.D.1 | Agricultural-10 Acres | Low Density Multiple Residential |
| Northpoint Development (MV2) | Add 182.5 acres to the Marysville UGA north of 152 nd St, west of 67 th | Yes | Rural Residential-10 | Urban Industrial Repeal GPP Objective LU 6.D and LU Policy 6.D.1 | Agricultural-10 Acre | Light Industrial |
| Wade Edelbrock (MON1) | Add 87 acres north of the Monroe UGA, northeast of Chain Lake Road | Yes | Rural Residential | Urban Low Density Residential | Rural-5 Acre | R-7,200 |
| Davis and Johnson (MON2) | Add 22 acres north of the Monroe UGA, west of Chain Lake Road | Yes | Rural Residential | Urban Low Density Residential | Rural-5 Acre | R-7,200 |
| City of Stanwood (STAN1) | Add 18 acres to the Stanwood UGA north of SR 532 | Yes | Riverway Commercial Farmland | Retain Riverway Commercial Farmland | Agricultural-10 Acre | Retain Agricultural-10 Acre |
| Charles Austin (SW8) | Add 116 acres to the SWUGA along 43 rd Ave, north or 196 th St, south of 188 th St. | Yes | Rural Residential | Urban Low Density Residential | Rural-5 Acre | R-7,200 |
| Norman Crooks (SW9) | Add 165 acres to the SWUGA north of Maltby Rd, south of 196 th St. | Yes | Rural Residential | Urban Medium Density Residential and Urban High Density Residential | Rural-5 Acre | Low Density Multiple Residential and Multiple Residential |
| CS Real Estate Development (SW10) | 14 acres located at 183 rd St. and State Route 527 in the SWUGA | No | Urban Industrial | Urban Center | Light Industrial | Urban Center |
| Todd McNeal (SW11) | 5 acres located near the intersection of 35 th Ave. SE & 168 th St. in the SWUGA | No | Urban Low Density Residential | Urban Medium Density Residential | R-9,600 | Low Density Multiple Residential |
| Mike Mietzner (SW12) | Amend Snohomish Coun development from 800 fe (TDR) receiving area. The proposed code amer city limits to the north and | et to 2000 feet easi | of State Route 99 right to a 497 acre unincorporate | of way and designate as | a transfer of develo | pment rights |
| Gerald Morrier (SW13) | Add 250 acres to the SWUGA along 156 th and south to 164 th | Yes | Rural Residential | Urban Low Density Residential | Rural-5 Acre | R-9,600 and R-7,200 |
| Janice Petrie (SW14) | Add 10.75 acres to the SWUGA south of Strumme Rd, east of Sunset Road | Yes | Rural Residential | Urban Medium Density Residential | Rural-5 Acre | Low Density Multiple Residential |
| RNK Investments LLC (SW15) | Add 64 acres to the SWUGA south of Strumme Rd, north of 169 th St. | Yes | Rural Residential | Urban Medium Density Residential | Rural-5 Acre | Low Density Multiple Residential |
| Village Life, Inc. (SW16) | Add 116 acres to the SWUGA along 43 rd Ave, north or 196 th St, south of 188 th St. | Yes | Rural Residential | Urban Medium Density Residential | Rural-5 Acre | Low Density Multiple Residential |

| APPLICANT | ACRES/LOCATION | URBAN GROWTH AREA EXPANSION | EXISTING GPP MAP | PROPOSED GPP MAP | EXISTING ZONE | PROPOSED ZONE |
|------------------------------|--|--------------------------------------|----------------------------|--|----------------------------|--|
| Town of Woodway (SW17) | Part 1) add 1,606 acres to SWUGA of incorporated area within Puget Sound, Part 2) expand SWUGA to add 641 acres unincorporated area west of Point Wells in Puget Sound | Yes | Part 1) N/A Part 2) N/A | Part 1) N/A Part 2) Urban Village (Point Wells pier only) | Part 1) N/A Part 2) N/A | Part 1) N/A Part 2) Planned Community Business (Point Wells pier only) |
| Van Dam Farms (RURAL1) | 78 acres east of the Marysville UGA, west of 67 th Ave, south of 132 nd St, north of 108 th | No | Rural Residential-10 | Rural Residential Repeal GPP Objective LU 6.D and LU Policy 6.D.1 | Agricultural-10 Acres | Rural-5 Acre |

At the hearing, the council may also consider alternatives/amendments to the proposed motion.

Where to Get Copies of the Docket Proposals: Full documentation, including maps, are available upon request by calling the Snohomish County Council Office at (425) 388-3494, 1-800-562-4367 x3494, TDD 1-800-877-8339 or e-mailing to Contact.Council@snoco.org.

<u>Website Access:</u> Proposed Motion 21-147, staff reports, maps, and other documents for all applications can be accessed through the County Council website at: https://snohomish.legistar.com/Legislation.aspx (Snohomish County Council - File #: 2021-0067) or https://www.snohomishcountywa.gov/2134/Council-Hearings-Calendar.

<u>Public Testimony</u>: Anyone interested may testify concerning the above described matter at the time and place indicated above or by remote participation in the meeting. The County Council may continue the hearing to another date to allow additional public testimony thereafter, if deemed necessary. Written testimony is encouraged and may be sent to the office of the Snohomish County Council at 3000 Rockefeller Ave M/S 609, Everett, WA 98201; faxed to (425) 388-3496 or e-mailed to Contact.Council@snoco.org. Submitting public comments 24 hours prior to the hearing will ensurethat comments are provided to the Council and appropriate staff in advance of the hearing.

<u>Party of Record:</u> You may become a party of record on this matter by sending a written request to the Clerk of the County Council at the above address, testifying at the public hearing, or entering your name andaddress on a register provided for that purpose at the public hearing.

American Disabilities Act Notice: Accommodations for persons with disabilities will be provided upon request. Please make arrangements one week prior to the hearing by calling Debbie Eco at (425) 388-3494, 1(800) 562-4367 X3494, or TDD 1(800) 877-8339.

QUESTIONS AND MAILING LIST: For additional information or specific questions on any of the docket proposals or for notification of future review by the county on these proposals, please contact Steve Skorney, Senior Planner, with Planning and Development Services at steve.skorney@snoco.org425-262-2207.

DATED this 28th day of December, 2021.

SNOHOHOMISH COUNTY COUNCIL Snohomish County, Washington

Debbie Eco, CMC Clerk of the Council

PUBLISH: January 5, 2022

Send Affidavit to: Council

Send Invoice to: Planning #107010

SNOHOMISH COUNTY COUNCIL

EXHIBIT # 3.3.2

FILE MOT 21-147

E-mailed public hearing notice 12/29/21 dle

PARTIES OF RECORD/DISTRIBUTION LIST

DAVID TOYER
TOYER STRATEGIC ADVISORS, INC
10519 20TH ST SE, SUITE 3
LAKE STEVENS, WA 98258
david@toyerstrategic.com david.k.toyer@gmail.com

PETER CONDYLES
TOYER STRATEGIC ADVISORS, INC
10519 20TH ST SE, SUITE 3
LAKE STEVENS, WA 98258
peter@toyerstrategic.com

CLAY WHITE LDC, INC 20210 142ND AVE NE WOODINVILLE, WA 98072 cwhite@ldccorp.com

MARTA BALDWIN 18823 43rd AVE SE BOTHELL, WA 98012 martajayne@gmail.com

CAITLIN WEAVER
CITY OF LAKE STEVENS
1812 MAIN STREET
PO BOX 257
LAKE STEVENS, WA 98258-0257
cweaver@lakestevenswa.gov

KELLY CHELIN Clerk City of Lake Stevens kchelin@lakestevenswa.gov

RUSS WRIGHT
CITY OF LAKE STEVENS
1812 MAIN STREET
PO BOX 257
LAKE STEVENS, WA 98258-0257
rwright@lakestevenswa.gov

MAYOR BRETT GAILEY CITY OF LAKE STEVENS 1812 MAIN STREET PO BOX 257 LAKE STEVENS, WA 98258-0257

Todd McNeal (SW11) - todd.a.mcneal@gmail.com

Eric Faison, Town of Woodway (SW17) - eric@townofwoodway.com

Brian Holtzclaw, Village Life (SW16) - brian@village-life.net

Janice Petrie (SW14) - snomom60@gmail.com

Charles Austin (SW8) - ckal8930@gmail.com

Mike Mietzner (SW12) - mikem@mietznergroup.com

Van Dam Farms (RURAL1) - nvddairy@aol.com

Northpoint Development (MV2) - tsmith@northpointkc.com

Natural 9 Holdings (MV1) - kaintztk@msn.com

Wade Edelbrock (MON1) - wade@waecoconstruction.com

Taylor McLaren (LS6) - tmclaren@toygaragestorage.com

Glenn Gustafson (LS5) - berserker.glenn@gmail.com

Dan Rankin, Dianne Allen, Town of Darrington (DR1) -

Dan.Rankin@darringtonwa.us dianne.allen@darringtonwa.us

Susan Davis (MON2) - Susan Davis <u>realestatesue@comcast.net</u>

Gerald Morrier (SW13) - morrierg@frontier.com

Brian Kalab, Dargey Lobsang, CS Real Estate Development (SW10)

- brian@insightengineering.net lobsang@anandacom.com

Ernie Velton (Norman Crooks SW9) - Ernie V@jshproperties.com

John Vangemert (MALT1) – john@jevrecycling.com

RNK Investments LLC (SW15) – <u>kaintztk@msn.com</u>

George Newman, Barghausen Consulting Engineers, Inc - gnewman@barghausen.com

Larry Lian larryli@johnlscott.com added and e-mailed public hearing notice 01/06/22 dle

Everett Daily Herald

Affidavit of Publication

State of Washington }
County of Snohomish } ss

Karen Cedarquist being first duly sworn, upon oath deposes and says: that he/she is the legal representative of the Everett Daily Herald a daily newspaper. The said newspaper is a legal newspaper by order of the superior court in the county in which it is published and is now and has been for more than six months prior to the date of the first publication of the Notice hereinafter referred to, published in the English language continually as a daily newspaper in Snohomish County, Washington and is and always has been printed in whole or part in the Everett Daily Herald and is of general circulation in said County, and is a legal newspaper, in accordance with the Chapter 99 of the Laws of 1921, as amended by Chapter 213, Laws of 1941, and approved as a legal newspaper by order of the Superior Court of Snohomish County, State of Washington, by order dated June 16, 1941, and that the annexed is a true copy of 2627751 as it was published in the regular and entire issue of said paper and not as a supplement form thereof for a period of 1 issue(s), such publication commencing on 01/05/2022 and ending on 01/05/2022 and that said newspaper was regularly distributed to its subscribers during all of said period.

The amount of the fee for such publication is

\$828.00,

Subscribed and sworn before me on this

day of

Notary Public in and for the State of Washington.

Account Name Snohomish County Planning Acct. 14107010 REQUESTED BY Debbie Eco PO/Notice Description Public Hearing for Motion 21-147

SNOHOMISH COUNTY COUNCIL

EXHIBIT # 3.3.3 **FILE** MOT 21-147

SNOHOMISH COUNTY COUNCIL
RECEIVED ____TIME ____

JAN 11 2022

| CC'D TO | OF | |
|---------|--------|-----|
| JLM | DIST 1 | GOT |
| JDG | | DLE |
| YSW | DIST 3 | ALC |
| HCB | DIST 4 | |
| NAG | DIST 5 | CMF |

Linda Phillips Notary Public State of Washington My Appointment Expires 8/29/2025 Commission Number 4417

SNOHOMISH COUNTY COUNCIL SNOHOMISH COUNTY, WASHINGTON

NOTICE OF PUBLIC HEARING

MOTION 21-147 SETTING THE FINAL DOCKET (XXI) OF NON-COUNTY-INITIATED AMENDMENTS TO THE SNOHOMISH COUNTY COMPREHENSIVE PLAN AND DEVELOPMENT REGULATIONS FOR COUNTY COUNCIL CONSIDERATION IN 2022

WEDNESDAY, January 19, 2022 © 10:30 a.m. and continuing thereafter as necessary in the Henry M. Jackson Board Room located on the 8th Floor of the Robert J. Drewel Building 3000 Rockefeller, Everett, Washington

NOTE: Due to current COVID-19 restrictions, Snohomish County Council is currently holding its public meetings remote only and will hold in-person meetings in conjunction with a remote platform when restrictions and conditions change. Please check the Council webpage 24 hours prior to the scheduled hearing time for the most up-to-date information https://www.snohomishcountywe.gov/2288/Meetings-Webcasts or contact the Council Clerk at 425-388-3494 or at contact.council@snoco.org

Zoom Webinar Information: Join online at https://zoom.us/l/94846850772 or by telephone call to 1-253-215-8782 or 1-301-715-8592 Meeting ID: 948 4685 0772

NOTICE IS HEREBY GIVEN, that the Snohomish County Council will hold a Public Hearing on the date and time indicated above to consider Proposed Motion No. 21-147. This motion will determine which, if any, of twenty-four requests to amend the General Policy Plan (GPP) of the Snohomish County Comprehensive Plan and implementing development regulations received by the county will be advanced for further processing and then brought back to the County Council for final consideration in 2024. This list of non-county-initiated proposals is known as Docket XXI.

You are encouraged to contact the Council office at 425-388-3494, e-mail contact.council@snoco.org. or visit the council website at: http://www.snohomishcountywa.gov/2134/Council-Hearings-Calendar for more information.

DESCRIPTION OF THE DOCKET XXI PROPOSALS

The county has received the following proposals to amend the comprehensive plan and/or development regulations.

| APPLICANT | ACRES/LOCATION | URBAN GROWTH AREA EXPANSION | EXISTING GPP MAP | PROPOSED GPP MAP | EXISTING ZONE | PROPOSED ZONE |
|------------------------------------|--|--------------------------------------|--|---|---|---|
| Town of Darrington (DR1) | Remove 262 acres from the northwest Darrington UGA. Add 265 acres to the northeast Darrington UGA, Add 19 acres to the southeast Darrington UGA | Yes | Urban Low Density Residential-3, Urban Industrial, Public/ Institutional Use, Rural Residential Diversification, Commercial Forest, Rural Industrial, Low Density Rural Residential, Rural Residential-10 Resource Transition | Urban Low Density Residential-3, Urban Industrial, Public/ Institutional Use, Rural Residential Diversification, Commercial Forest, Rural Industrial | Heavy Industrial, R-12.500, Forestry, Rural Diversification, Rural Industrial | Heavy Industrial, R- 12.500, Forestry, Rural Diversification, Rural Industrial |
| City of Lake Stevens (LS1) | Add 296 acres to the Lake Stevens UGA north of SR 92 and east of SR 9 | Yes | Rural Residential | Urban Industrial | Rural-5 Acre | Light Industrial |
| City of Lake Stevens (LS2) | Add 3.42 acres to the east of Lake Stevens UGA, at Machias Road and 28 th St NE | Yes | Rural Residential | Urban Industrial | Rural-5 Acre | Heavy Industrial |
| City of Lake Stevens (LS3) | Add 516 acres west of Lake Stevens UGA and east of Sunnyside Rd. | Yes | Rural Residential | Urban Low Density Residential | Rural-5 Acre, PRD-7,200 | R-7,200, PRD-7,200 |
| City of Lake Stevens (LS4) | Add 683 acres south of Lake Stevens UGA, north of 36 th St, west of 103 rd Ave | Yes | Rural Residential | Urban Low Density Residential, Urban Commercial | Rural-5 Acre; Rural Business | R-7,200, General Commercial |
| Glenn Gustafson (LS5) | Add 81 acres to the Lake Stevens UGA east of Machias Rd, south of 20 th St, | Yes | Rural Residential | Urban Industrial, Urban Medium Density Residential, Public/Institutional Use | Rural-5 Acre | Light Industrial, R- 7,200 |
| Taylor McLaren (LS6) | Add 287 acres to the Lake Stevens UGA north of SR 92 near intersection with Machias Rd. | Yes | Rural Residential, Rural Residential-5 | Urban Medium Density Residential, Urban Commercial | Rural-5 Acre | Low Density Multiple Residential, Community |
| John Vangemert (MALT1) | Add 11.75 acres to the Maitby UGA south of 240th St, east of Snohomish Woodinville Road | Yes | Rural Residential | Urban Industrial | Rural-5 Acre | Business Light Industrial |
| Natural 9 Holdings (MV1) | Add 141 acres east of the Marysville UGA and south of 132 nd St. | Yes | Rural Residential-10 | Urban Medium Density Residential Repeal GPP Objective LU 6.D and LU Policy 6.D.1 | Agricultural-10 Acres | Low Density Multiple Residential |
| Northpoint Development (MV2) | Add 182.5 acres to the Marysville UGA north of 152 nd St, west of 67 th | Yes | Rural Residential-10 | Urban Industrial Repeal GPP Objective LU 6.D and LU Policy 6.D.1 | Agricultural-10 Acre | Light Industrial |
| Wade Edelbrock (MON1) | Add 87 acres north of the Monroe UGA, northeast of Chain Lake Road | Yes | Rural Residential | Urban Low Density Residential | Rural-5 Acre | R-7,200 |
| | Add 22 acres north of | | | | Rural-5 Acre | |

| Johnson (MON2) | of Chain Lake Road | Yes | Rural Residential | Urban Low Density Residential | | K-7,200 |
|--|--|--------------------|--|--|--------------------------|---|
| City of Stanwood (STAN1) | Add 18 acres to the Stanwood UGA north of SR 532 | Yes | Riverway Commercial Farmland | Retain Riverway Commercial Farmland | Agricultural-10 Acre | Retain Agricultural-10 Acre |
| Charles Austin (SW8) | Add 116 acres to the SWUGA along 43 rd Ave, north or 196 th St, south of 188 th St. | Yes | Rural Residential | Urban Low Density Residential | Rural-5 Acre | R-7,200 |
| Norman Crooks (SW9) | Add 165 acres to the SWUGA north of Maltby Rd, south of 196 th St. | Yes | Rural Residential | Urban Medium Density Residential and Urban High Density Residential | Rural-5 Acre | Low Density Multiple Residential and Multiple Residential |
| CS Real Estate Development (SW10) | 14 acres located at 183 rd St. and State Route 527 in the SWUGA | No | Urban Industrial | Urban Center | Light Industrial | Urban Center |
| Todd McNeal (SW11) | 5 acres located near the intersection of 35 th Ave, SE & 168 th St. in the SWUGA | No | Urban Low Density Residential | Urban Medium Density Residential | R-9,600 | Low Density Multiple Residential |
| Mike Mietzner (SW12) | Amend Snohomish Coun development from 800 fer (TDR) receiving area. The proposed code amer city limits to the north and | et to 2000 feet ea | st of State Route 99 right oly to a 497 acre unincorp | of way and designate as | a transfer of develo | opment rights |
| Gerald Morrier (SW13) | Add 250 acres to the SWUGA along 156 th and south to 164 th | Yes | Rural Residential | Urban Low Density Residential | Rural-5 Acre | R-9,600 and R-7,200 |
| Janice Petrie (SW14) | Add 10.75 acres to the SWUGA south of Strumme Rd, east of Sunset Road | Yes | Rural Residential | Urban Medium Density Residential | Rural-5 Acre | Low Density Multiple Residential |
| RNK Investments LLC (SW15) | Add 64 acres to the SWUGA south of Strumme Rd, north of 169 th St. | Yes | Rural Residential | Urban Medium Density Residential | Rural-5 Acre | Low Density Multiple Residential |
| Village Life, Inc. (SW16) | Add 116 acres to the SWUGA along 43 rd Ave, north or 196 th St, south of 188 th St. | Yes | Rural Residential | Urban Medium Density Residential | Rural-5 Acre | Low Density Multiple Residential |
| Town of Woodway | Part 1) add 1,606 acres to SWUGA of | Yes | Part 1) N/A | Part 1) N/A | Part 1) N/A | Part 1) N/A |
| (SW17) | incorporated area within Puget Sound, Part 2) expand SWUGA to add 641 acres unincorporated area west of Point Wells in Puget Sound | | Part 2) N/A | Part 2) Urban Village (Point Wells pier only) | Part 2) N/A | Part 2) Planned Community Business (Point Wells pier only) |
| Van Dam Farms (RURAL1) | 78 acres east of the Marysville UGA, west of 67 th Ave, south of (5' nd St, north of 108 th | No | Rural Residential-10 | Rural Residential Repeal GPP Objective LU 6.D and LU Policy 6.D.1 | Agricultural-10 Acres | Rural-5 Acre |

At the hearing, the council may also consider alternatives/amendments to the proposed motion.

Where to Get Copies of the Docket Proposals: Full documentation, including maps, are available upon request by calling the Snohomish County Council Office at (425) 388-3494, 1-800-562-4367 x3494, TDD 1-800-877-8339 or e-mailing to Contact Council@snoco.org.

Website Access: Proposed Motion 21-147, staff reports, maps, and other documents for all applications can be accessed through the County Council website at: https://snchomish.legistar.com/Legislation.aspx (Snohomish County Council - File #: 2021-0067) or https://snchomish.legistar.com/Legislation.aspx (Snohomish County Council - File #: 2021-0067) or https://snchomish.legistar.com/Legislation.aspx (Snohomish County Council - File #: 2021-0067) or https://snchomish.legistar.com/Legislation.aspx (Snohomish County Council - File #: 2021-0067) or https://snchomish.county-mail.gov/2134/Council-Hearings-Calendar.

Public Testimony: Anyone interested may testify concerning the above described matter at the time and place indicated above or by remote participation in the meeting. The County Council may continue the hearing to another date to allow additional public testimony thereafter, if deemed necessary. Written testimony is encouraged and may be sent to the office of the Snohomish County Council at 3000 Rockefeller Ave M/S 609, Everett, WA 98201; faxed to (425) 388-3496 or e-mailed to Contact Council@snoco.org. Submitting public comments 24 hours prior to the hearing will ensure that comments are provided to the Council and appropriate staff in advance of the hearing.

Party of Record: You may become a party of record on this matter by sending a written request to the Clerk of the County Council at the above address, testifying at the public hearing, or entering your name and address on a register provided for that purpose at the public hearing.

American Disabilities Act Notice: Accommodations for persons with disabilities will be provided upon request. Please make arrangements one week prior to the hearing by calling Debbie Eco at (425) 388-3494, 1(800) 562-4367 X3494, or TDD 1(800) 877-8339.

QUESTIONS AND MAILING LIST: For additional information or specific questions on any of the docket proposals or for notification of future review by the county on these proposals, please contact Steve Skorney, Senior Planner, with Planning and Development Services at steve-skorney@snoco.org 425-262-2207.

DATED this 28th day of December, 2021.

SNOHOHOMISH COUNTY COUNCIL Snohomish County, Washington

/s/ Debbie Eco. CMC Clerk of the Council

cil 2627751

Tra

Mot

MA Motorho and trailei er any ty Will p 360-4



NOTICI CONTR
Washington
(RCW 18.27 that all adverfor construct services inclit tabor & Indu
number in the Failure to obof registration on the regin all advertic a fine up to \$
unregistered more informa& Industries ance Service
1-800-647-0:
out L & 1's int
www.wa.gov

Home Fencin



•Decks • S • Fences

• Custom §

Carports

Creative
 Handrails

• Steps • Rebuilds

Cons Call 42!



6 Pla

Published: January 5, 2022.

SNOHOMISH COUNTY COUNCIL

EXHIBIT # 3.4.1

FILE MOT 21-147

From: Skorney, Steve

Sent: Thursday, December 2, 2021 11:05 AM

To: Nehring, Nate; Dunn, Megan; Wright, Stephanie; Mead, Jared; Low, Sam; Countryman, Ryan

Cc: Thomas, Geoffrey; Wiita, Russell; Rhyne, Paula; Thompson, Joshua; Ewert, Angela; Cheesman, Darcy;

Klein, Ken; McCrary, Mike; Killingstad, David; Lao, Elena; Eco, Debbie; Kisielius, Laura

Subject: County Council Planning Committee Action Item - Motion 21-147 Setting Final Docket XXI

Attachments: Revised_Docket XXI initial applications summary table.pdf

Follow Up Flag: Follow up Flag Status: Completed

County Council members:

Please find attached an updated Docket XXI summary table and updated individual PDS docket evaluations and recommendations for your review in advance of a December 7, 2021, PDS briefing of the County Council Planning Committee. Next steps include setting time and date for a County Council public hearing on Motion 21-147 which will list the proposals to be placed on Final Docket XXI for further processing in conjunction with the 2024 Comprehensive Plan Update.

G:\Temp\Docket XXI 2021 County-Initiated non-ordinance\DocketXXI initial evals PDS recs\PDS Docket XXI Initial Evals December PDS recs\Docket XXI PDS Initial Evals 12-2-21

The summary table and revised PDS evaluations reflect recent transportation analysis, additional policy evaluation considerations, and new information from the Snohomish County Tomorrow Steering Committee recommended 2044 initial population and employment growth targets and the adopted 2021 Buildable Lands Report for Snohomish County.

PDS originally evaluated 24 Docket XXI applications by the March 31, 2021, deadline and briefed the County Council Planning Committee on May 4, 2021. At that time, PDS recommended further processing of two UGA infill proposals, CS Real Estate Development (SW10) and Mike Mietzner (SW12), and a portion of one UGA boundary adjustment proposal that would add incorporated land to the Town of Woodway (SW17).

Based on new information, <u>PDS</u> is now recommending three additional proposals be placed on the final docket - two <u>UGA</u> expansion proposals, City of Lake Stevens (LS2) and Janice Petrie (SW14) and one <u>UGA</u> infill proposal, Todd McNeal (SW11).

Both the LS2 and SW14 UGA expansion proposals would add a limited amount of capacity to UGAs with identified capacity shortfalls (LS2 - employment and SW14 - population). Since both the LS2 and SW14 are relatively small in size it may be possible to demonstrate through additional analysis that adequate urban transportation improvements are available or programmed to serve the site. Also, the SW14 proposal site is located outside of the environmentally sensitive Little Bear Creek drainage basin.

Subject to further analysis, urban transportation improvements may be available or programmed to serve the SW11 UGA infill proposal site, which is located within a designated high-capacity transit (HCT) community. Further analysis would also be necessary to determine the extent that SW11 contributes to the overcapacity conditions on 35th Ave. SE.

The County Council is required to review the PDS recommendations according to the schedule established in SCC 30.74.015(2). The County Council has the legislative discretion to determine in a public hearing which of the docket proposals should be further processed on the final docket. The County Council also has the option of modifying a docket proposal for placement on the final docket that addresses reasons provided by PDS to not further process the proposal.

Notice of a County Council public hearing to set a final docket, at a minimum, requires a one-time publication of the hearing notice in the official county newspaper and posting of the hearing notice on the official county website.

The County Council has the discretion to direct the Council Clerk, under SCC 30.73.070(3), to use additional methods to provide notice in order to obtain public participation. Past County Council hearings to set a final docket have included a mailing of public hearing notices to property owners within areas impacted by proposed changes to the Future Land Use Map of the GMA Comprehensive Plan and implementing rezone.

PDS recommends that notices of the County Council's hearing to set the final docket be mailed to property owners affected by the docket proposals according to the requirements of SCC30.73.070(3). As a reminder, docket applicants are responsible for the costs associated with the printing, publishing, and mailing of notice for any public hearing required for the applicant's docket proposal according to SCC 30.74.050(3).

Please feel free to contact me If you have any questions.

Thank you

Steve Skorney, Senior Planner, Long Range Planning Snohomish County Planning and Development Services
3000 Rockefeller Avenue M/S 604 | Everett, WA 98201
425-262-2207 steve.skorney@snoco.org

Docket XXI – Updated PDS Initial Evaluations Summary – 12/2/21

| Docket Applicant | UGA Boundary Change Urban Infill Other Location | | Recommend on Final Docket | | |
|-------------------------------|--|-----|----------------------------|--|-----|
| Darrington UGA | | | | | |
| (DR1) Town of Darrington | Remove 262 acres (ULDR3/UI/PIU) from NW portion of UGA; Add 272 ac. (ULDR3/UI/PIU) to the NE boundary; and Add 20 ac. (ULDR3) to the SE boundary | N/A | N/A | Removal area is the westerly portion of the UGA and north of SR 530; addition areas are north of the town along SR 530 and south of the town, west of Clear Creek Rd | No |
| Lake Stevens UGA | | | | | |
| (LS1) City of Lake Stevens #1 | Add 296 acres (UI) to the north UGA boundary | N/A | N/A | North of SR 92 and city limits, east of SR 9 and south of 44 th St. NE | No |
| (LS2) City of Lake Stevens #2 | Add 3.42 acres (UI) to the east UGA boundary | N/A | N/A | Southeast corner of 28 th St. NE and Machias Rd. | Yes |
| (LS3) City of Lake Stevens #3 | Add 516 acres (ULDR) to the west UGA boundary | N/A | N/A | West of city limits, east of Sunnyside Blvd., south of Soper Hill Rd., north of SR 204 | No |
| (LS4) City of Lake Stevens #4 | Add 683 acres (ULDR/UCOM) to the south UGA boundary | N/A | N/A | South of city limits, west of 103 rd Ave. SE, north of 36 th St, SE, east of US 2 | No |
| (LS5) Glenn Gustafson | Add 81 acres (UI/UMDR/PIU) to the east UGA boundary | N/A | N/A | East of Machias Rd., south of 20 th St. NE | No |
| (LS6) Taylor McLaren | Add 287 acres (UMDR/UCOM) to the northeast UGA boundary | N/A | N/A | North of city limits and northwest of the intersection of SR 92 and Machias Rd. and east of 118 th and 123 rd Aves. | No |
| Maltby UGA | | | | | |
| (MALT1) John Vangemert | Add 11.75 acres (UI) to the southeast UGA boundary | N/A | N/A | South of 240 th St. SW, east of Snohomish-Woodinville Rd and adjacent to the King County line | No |

Docket XXI – Updated PDS Initial Evaluations Summary – 12/2/21

| Docket Applicant | UGA Boundary Change | Urban Infill | Other | Location | Recommend on Final Docket |
|--------------------------------------|---|---|---|---|------------------------------|
| Marysville UGA | | | | | |
| (MV1) Natural 9 Holdings | Add 141 acres (UMDR) to the east UGA boundary | N/A | <u>Delete</u> GPP Objective LU6.D and Policy LU6.D.1 | East of city limits, south of 132 nd St. NE and west of 67 th Ave. NE | No |
| (MV2) Northpoint Development | Add 182.5 acres (UI) to the east UGA boundary | N/A | Delete GPP Objective LU6.D and Policy LU6.D.1 | North and east of city limits, north of 152 nd St. NE and west of 67 th Ave. NE | No |
| Monroe UGA | | | | | |
| (MON1) Wade Edelbrock | Add 87 acres (ULDR) to the north UGA boundary | N/A | N/A | North of city limits and northeast of Chain Lake Road | No |
| (MON2) Davis-Johnson | Add 22 acres (ULDR) to the north UGA boundary | N/A | N/A | North of city limits and west of Chain Lake Road | No |
| Stanwood UGA | | | | | |
| (STAN1) City of Stanwood WITHDRAWN | Add 18 acres (PIU/retain RCF) to the west UGA boundary | N/A | N/A | North of SR 532 and the city limits and bounded on the west by the Stillaguamish River | No |
| Southwest UGA | | | | | |
| (SW8) Charles Austin | Add 116 acres (ULDR) to the east UGA boundary | N/A | N/A | Along both sides of 43 rd Ave.; north of Jewel Rd./196 th St. SE, south of 188 th St. SE, west of transmission lines | No |
| (SW9) Norman Crooks | Add 165 acres (ULDR/UMDR/UHDR) to the east UGA boundary | N/A | N/A | Along both sides of 43 rd Ave., south of Jewel Rd./196 th St. SE, north of Maltby Rd., west of transmission lines | No |
| (SW10) CS Real Estate Development | N/A | Redesignate 14 acres from UI to Urban Center with implementing zoning | N/A | SW corner of 183 rd St. SE and SR 527 | Yes |
| (SW11) Todd McNeal | N/A | Redesignate 5 acres from ULDR to UMDR with implementing zoning | N/A | West side of 35 th Ave. SE, south of 164 th St. SE and north of 168 th St. SE | Yes |

Docket XXI – Updated PDS Initial Evaluations Summary – 12/2/21

| Docket Applicant | UGA Boundary Change | Urban Infill | Other | Location | Recommend on Final Docket |
|------------------------|--|------------------|---|---|------------------------------|
| (SW12) Mike Mietzner | N/A | N/A | Amend SCC 30.23.040(14) to increase area eligible for higher density MFR development from 800' to 2000' east of SR99 ROW | The proposed code amendment would apply to the area east of the SR99 ROW located between Everett city limits to the north and SR525 to the south | Yes |
| (SW13) Gerald Morrier | Add 250 acres (ULDR) to the north and east UGA boundary | N/A | N/A | Both sides of 156 th St. SE, north of 164 th St. SE, west to Sunset Rd. and transmission line | No |
| (SW14) Janice Petrie | Add 10.75 acres (UMDR) to the east UGA boundary | <mark>N/A</mark> | N/A | South of Strumme Rd. and east of Sunset Rd. | Yes |
| (SW15) RNK Investments | Add 64 acres (UMDR) to the east UGA boundary | N/A | N/A | South of Strumme Rd., north of 169 th St. SE, east of Sunset Rd. | No |
| (SW16) Village Life | Add 116 acres (UMDR) to the east UGA boundary | N/A | N/A | Along both sides of 43 rd Ave.; north of Jewel Rd./196 th St. SE, south of 188 th St. SE, west of transmission lines | No |
| (SW17) Town of Woodway | Part 1) Add remaining portion of the Town limits within Puget Sound to the SWUGA; 2) Expand SWUGA boundary adjacent to unincorporated Point Wells west to the county line in Puget Sound | N/A | Amend Woodway's MUGA boundary to be consistent with proposed UGA boundary change | West of Woodway and Point Wells to the county jurisdictional line in Puget Sound | Yes – Part 1 No – Part 2 |
| Rural Area | | | | | |
| (RURAL1) Van Dam Farms | N/A | N/A | Redesignate 78 acres from RR-10 to RR and rezone from A-10 to R-5 Delete GPP Objective LU6.D and Policy LU6.D.1 | West of 67 th Ave. NE, east of Marysville UGA, south of 132 nd St. NE, north of 108 th St. NE | No |



Snohomish County Council

Action: Continued Hearing for Docket XXI

ECAF: 2021-0067

Proposal: Motion 21-147

Analyst: Ryan Countryman

Date: March 2, 2022

Consideration

Continued hearing on Motion 21-147, approving the Final List of Amendments to the GMA Comprehensive Plan (GMACP) And Growth Management Act (GMA) Development Regulations for Docket XXI.

Background and Analysis

The hearing for Docket XXI was continued from January 19, 2022, to March 2, 2022. This supplemental staff report summarizes key background information and provides new information not available on January 19.

Placing a docket proposal on the final list of amendments for consideration means that the proposal will be studied among the action alternatives in the Environmental Impact Statement (EIS) for an update to the GMACP due in 2024. Continuing to study a docket proposal does not ensure adoption in 2024. Studying a proposal in the EIS only means that the County Council wishes have more complete information available about a proposal when adopting an updated plan in 2024. There are 24 docket proposals under consideration.

Planning and Development Services (PDS) provided briefings and recommendations to the County Council on Docket XXI on May 4, May 18, and December 7, 2021. This took place in Planning and Community Development Committee (PCDC) meetings. The last recommendations from PDS were dated December 2, 2021. Discussion of these latest recommendations took place at the December 7 PCDC meeting.¹

The hearing on for Docket XXI began on January 19, 2022. This included lengthy public comment followed by discussion between County Councilmembers on ways to address several overlapping docket proposals. The County Council continued the hearing to March 2, 2022. This

¹ PDS' summary table of its December 2, 2021, recommendations are available at: https://snohomish.legistar.com/View.ashx?M=F&ID=10380986&GUID=FB58A31B-ABC5-4B70-9F5A-D2461309E0AB. This is also identified as "3.1.5A Revised Initial Applications Summary" in the hearing packet for Motion 21-147.

was in part to allow for discussion of council-initiated plan amendments that might substitute for some of the docket proposals made by private applicants or outside agencies.

On March 1, 2022, the County Council discussed several motions in PCDC that, if passed, would refer council-initiated amendments to PDS for study in the EIS alternatives for the 2024 GMACP update. Four (4) motions overlap, in whole or in part, with ten (10) of the docket proposals. For processing reasons, docket applications and referral motions should not overlap. Councilmembers decided to continue the discussion of the referral motions in PCDC to March 15. One reason for this was to allow completion of action on Docket XXI on March 2. If the County Council places a docket proposal that overlaps with a referral motion on the final docket, then council staff will be able to revise the referral motion to take out the overlapping part of the referral. Another option would be for councilmembers to indicate preference for the referral motion instead of placing a docket proposal on the final docket; however, this does not ensure that eventual action by the County Council would move the referral motion forward because those actions have not yet happened.

Motions to potentially refer council-initiatives are not the only new information since the Docket XXI hearing began on January 19. The County Council has received many comments presenting arguments for or against various docket proposals. These are identified as "Additional Public Testimony" in the links to the agenda. Among these, the Town of Woodway has revised its docket proposal (SW17) to reduce the second part of its UGA expansion request into Puget Sound so that the request now matches a surveyed lease area for a pier that extends beyond the current UGA.² PDS has not provided an updated recommendation saying whether they now support the second part of Woodway's request (PDS' December 2, 2021, recommendation supports only the first of the two-part Woodway request).

A similar change to reduce the size of a docket proposal came from the representative for RNK Investments (SW15) on December 12, 2021. This would reduce the size of the SW15 proposal to potentially address concerns raised by PDS in the December 2 recommendations.³ PDS did not respond. However, the issue may be moot since one of the referral motions would include all the SW15 area (and more) for study in the plan alternatives, but as a council-initiated amendment rather than a private docket application.

The following table includes the same information on all 24 docket proposals provided by PDS in the December 2, 2021, departmental recommendations. This table also adds new information described above, including identifying which docket proposals overlap with which proposed referral motion.

Supplemental Council Staff Report Motion 21-147

² The Woodway request is dated January 17, 2022. It appears on PDF pages 132 to 136 of the "Additional Public Testimony (added 01/24/22)" file. This is available at: https://snohomish.legistar.com/View.ashx?M=F&ID=10423826&GUID=C1FC31F9-E56B-4F8E-9B5B-5CB84A0DFF97

³ See December 12, 2021, letter from David Toyer which appears on PDF pages 42 to 60 of the "Written Responses and Public Testimony" file. This is available at: https://snohomish.legistar.com/View.ashx?M=F&ID=10380596&GUID=BF789BA1-D797-44F8-AF9B-621BD76385B2.

Table 1: Addition of information on motions for council-initiated plan amendments and other changes to the December 12, 2021, recommendations by PDS (new information highlighted)

| Docket Applicant | UGA Boundary Change | Urban Infill | Other | Location | PDS (Dec 2, 2021) Recommendation for Final Docket | Related Motion(s) | Notes |
|---|--|--------------|-------|--|---|----------------------|--|
| Darrington UGA | | | | | | | |
| (DR1) Town of Darrington | Remove 262 acres (ULDR3/UI/PIU) from NW portion of UGA; Add 272 ac. (ULDR3/UI/PIU) to the NE boundary; and Add 20 ac. (ULDR3) to the SE boundary | N/A | N/A | Removal area is the westerly portion of the UGA and north of SR 530; addition areas are north of the town along SR 530 and south of the town, west of Clear Creek Rd | No (See Notes) | Motion 22-092 | 1-PDS staff may have new information available during the hearing that was not part of the December 2, 2021, recommendation, or preparation of Motion 22-095. 2-Motion 22-095 would add part of the DR1 proposal (107 acres to the NE boundary) |
| Lake Stevens UGA | | | | | | | |
| (LS1) City of Lake Stevens #1 | Add 296 acres (UI) to the north UGA boundary | N/A | N/A | North of SR 92 and city limits, east of SR 9 and south of 44th St. NE | No | None | |
| (LS2) City of Lake Stevens #2 | Add 3.42 acres (UI) to the east UGA boundary | N/A | N/A | Southeast corner of 28th St. NE and Machias Rd. | Yes | None | |
| (LS3) City of Lake Stevens #3 | Add 516 acres (ULDR) to the west UGA boundary | N/A | N/A | West of city limits, east of Sunnyside Blvd., south of Soper Hill Rd., north of SR 204 | No | Motion 22-095 | Motion 22-095 would add 211 acres in the area proposed in LS3 (out of 302 total acres proposed by the motion) |
| (LS4) City of Lake Stevens #4 | Add 683 acres (ULDR/UCOM) to the south UGA boundary | N/A | N/A | South of city limits, west of 103rd Ave. SE, north of 36th St, SE, east of US 2 | No | Motion 22-095 | Motion 22-095 would add 6 acres in the area proposed in LS3 (out of 302 total acres proposed by the motion) |
| (LS5) Glenn Gustafson | Add 81 acres (UI/UMDR/PIU) to the east UGA boundary | N/A | N/A | East of Machias Rd., south of 20th St. NE | No | None | |
| (LS6) Taylor McLaren | Add 287 acres (UMDR/UCOM) to the northeast UGA boundary | N/A | N/A | North of city limits and northwest of the intersection of SR 92 and Machias Rd. and east of 118th and 123rd Aves. | No | <mark>None</mark> | |
| Maltby UGA | | | | | | | |
| (MALT1) John Vangemert Marysville UGA | Add 11.75 acres (UI) to the southeast UGA boundary | N/A | N/A | South of 240th St. SW, east of Snohomish-Woodinville Rd and adjacent to the King County line | No | Motion 22-098 | Motion 22-098 would add 255 acres to the Maltby UGA, including the Vangemert property |

| Docket Applicant | UGA Boundary Change | Urban Infill | Other | Location | PDS (Dec 2, 2021) Recommendation for Final Docket | Related Motion(s) | Notes Notes |
|--|--|---|---|--|---|----------------------|--|
| (MV1) Natural 9 Holdings | Add 141 acres (UMDR) to the east UGA boundary | N/A | Delete GPP Objective LU6.D and Policy LU6.D.1 | East of city limits, south of 132nd St. NE and west of 67th Ave. NE | No | None | |
| (MV2) Northpoint Development | Add 182.5 acres (UI) to the east UGA boundary | N/A | Delete GPP Objective LU6.D and Policy LU6.D.1 | North and east of city limits, north of 152nd St. NE and west of 67th Ave. NE | No | None | |
| Monroe UGA | | | | | | | |
| (MON1) Wade Edelbrock | Add 87 acres (ULDR) to the north UGA boundary | N/A | N/A | North of city limits and northeast of Chain Lake Road | No | None None | |
| (MON2) Davis- Johnson | Add 22 acres (ULDR) to the north UGA boundary | N/A | N/A | North of city limits and west of Chain Lake Road | No | None | |
| Stanwood UGA | | | | | | | |
| (STAN1) City of Stanwood WITHDRAWN | Add 18 acres (PIU/retain RCF) to the west UGA boundary | N/A | N/A | North of SR 532 and the city limits and bounded on the west by the Stillaguamish River | No | None | |
| Southwest UGA | _ | | | _ | | | |
| (SW8) Charles Austin | Add 116 acres (ULDR) to the east UGA boundary | N/A | N/A | Along both sides of 43rd Ave.; north of Jewel Rd./196th St. SE, south of 188th St. SE, west of transmission lines | No | Motion 22-090 | 1-Motion 22-090 would include all of SW8, but at the UMDR designation. 2-SW8 and SW16 are for the same area. SW16 proposes a different density (UMDR) |
| (SW9) Norman Crooks | Add 165 acres (UMDR/UHDR) to the east boundary of the UGA | N/A | N/A | Along both sides of 43rd Ave., south of Jewel Rd./196th St. SE, north of Maltby Rd., west of transmission lines | No | Motion 22-090 | Motion 22-090 would include all of SW9 |
| (SW10) CS Real Estate Development | N/A | Redesignate 14 acres from UI to Urban Center with implementing zoning | N/A | SW corner of 183rd St. SE and SR527 | Yes | None | |
| (SW11) Todd McNeal | N/A | Redesignate 5 acres from ULDR to UMDR with implementing zoning | N/A | !6516 35th Ave. SE | Yes | None | |
| (SW12) Mike Mietzner | N/A | N/A | Amend SCC 30.23.040(14) to increase area eligible for higher density MR development from 800' to 2000' east of SR99 ROW | The proposed code amendment would apply to the area east of the SR99 ROW located between Everett city limits to the north and SR525 to the south | Yes | None | |

| Docket Applicant | UGA Boundary Change | Urban Infill | Other | Location | PDS (Dec 2, 2021) Recommendation for Final Docket | Related Motion(s) | Notes Notes |
|----------------------------|--|--------------|---|---|---|----------------------|---|
| (SW13) Gerald Morrier | Add 250 acres (ULDR) to the north and east UGA boundary | N/A | N/A | Both sides of 156th St. SE, north of 164th St. SE, west to Sunset Rd. and transmission line | No | Motion 22-090 | Motion 22-090 would include only the west 158 acres of SW13 |
| (SW14) Janice Petrie | Add 10.75 acres (UMDR) to the east UGA boundary | N/A | N/A | South of Strumme Rd. and east of Sunset Rd. | Yes | Motion 22-090 | 1- Motion 22-090 would include all of SW14, but at ULDR densities2-SW14 partially overlaps with SW15 |
| (SW15) RNK Investments | Add 64 acres (UMDR) to the east UGA boundary | N/A | N/A | South of Strumme Rd., north of 169th St. SE, east of Sunset Rd. | No (see Note 3) | Motion 22-090 | 1- Motion 22-090 would include all of SW14, but at ULDR densities 2-SW15 partially overlaps with SW14 3-Applicant representative David Toyer proposed reducing the SW15 boundaries in a December 12, 2021, letter |
| (SW16) Village Life | Add 116 acres (UMDR) to the east UGA boundary | N/A | N/A | Along both sides of 43rd Ave.; north of Jewel Rd./196th St. SE, south of 188th St. SE, west of transmission lines | No | Motion 22-090 | 1-Motion 22-090 would include all of SW16. 2-SW16 and SW8 are for the same area. SW8 proposes a lower density (ULDR) |
| (SW17) Town of Woodway | Part 1) Add remaining portion of the Town limits within Puget Sound to the SWUGA; Part 2) Expand SWUGA boundary adjacent to unincorporated Point Wells west to the county line in Puget Sound [See note] | N/A | Amend Woodway's MUGA boundary to be consistent with proposed UGA boundary change | West of Woodway and Point Wells to the county jurisdictional line in Puget Sound | Yes – Part 1 No – Part 2 (See notes) | None | Mayor Michael Quinn proposed a revision to Part 2 in a January 17, 2022, letter, requesting that Part 2 only include the surveyed area for a 2003 DNR lease for the pier. |
| Rural Area (RURAL1) Van | N/A | N/A | Redesignate 78 acres | West of 67th Ave. NE, east of | No | None None | |
| Dam Farms | | | from RR-10 to RR and rezone from A-10 to R- 5 Delete GPP Objective LU6.D and Policy LU6.D.1 | Marysville UGA, south of 132nd St. NE, north of 108th St. NE | | | |